# How I got involved with Earth Expansion

## David Noel

### The accidental expansionist

y involvement with the topic of an Expanding Earth was both indirect and accidental. I do have a science background — I got my degree at Cambridge in what was called the Natural Science Tripos, studying Physics, Chemistry, Mathematics, and Crystallography (this last involved the ordered structure of solids). After University, I was called up for National Service, and had the opportunity to study Russian at the Joint Services School for Linguists at Crail, Scotland.

After qualifying at JSSL, I served with the Intelligence Corps in the UK and in Germany. I used to buy Russian scientific books at Collets in London, and got quite fluent in Russian scientific literature. In those days, a lot of good science was done in the USSR, and much was published in journals put out by the Academy of Sciences of the Soviet Union. Cover-to-cover translations of some of these journals were done by commercial publishers in the West, and I did some thousands of pages of translations on a number of scientific topics for these publishers, also a book on electron-diffraction analysis of claymineral structures.

After National Service, I got a job at a company called Cape Building Products, who had an extensive site near Uxbridge, Middlesex, in the western suburbs of London. I worked as an industrial chemist in their laboratories for five years, ending up heading their works laboratory. Cape made cement-based building boards, and also a type of sandlime brick called Flint Bricks.

Sand-lime bricks are not kiln-fired like ordinary clay bricks, but are cooked in vast pressure-cookers called autoclaves, in which the sand and lime components react together to form tough solids. Flint bricks are a special type of these bricks, where the sand is replaced by crushed flints, natural globules of amorphous silica occurring in chalk deposits. In some places, as along the banks of the Seine Valley, flints occur in pronounced layers, looking like dashed lines drawn on a sheet of paper.

The company had chosen the site for their factory because it lay in a river valley, and on one part of the site there was a thick deposit of flints, in what is called a terminal moraine. In the distant past, this is where one of the vast glaciers which once covered parts of England had run out of steam. The glacier had carried with it loads and loads of rounded flint pebbles and rocks, and when its tongues of ice had melted, more or less on the same spot, it had deposited its loads of flints in a thick layer.

Sometimes, along with the flints, the workers at the flint mine came across fossils, and as the workers knew of my interest in these, from time to time they gave me some. I have a nice fossil sea-urchin, about 8 cm across, made entirely of flint — it seems that the flints were in the form of silica gel at the time they were deposited, and this gel had filled the shell of the sea-urchin.

Another trophy from the flint pit was a complete mammoth tooth, about 30 cm long. I took it up to the Science Museum in London, where it was identified as from *Elephas primigenius* (the red colour is from a preservative coating).

During the time I worked at Cape, I enrolled at technical school to study for A-level Geology. All the above is rather incidental, but shows that I did have a background in geology and other physical sciences.

In 1964 I migrated to Australia under one of the Australian Government's assisted passage schemes (participants were known as "Ten Pound Poms"). I got a job at the University of Western Australia Library looking after their science books — universities in Australia were expanding rapidly at that time, and they drew in a lot of staff from other countries.

One day, I was having lunch with a colleague in the staff canteen, and for some reason, he said to me "You know, I think nuts ought to be a good thing to get into into." This was more or less out of the blue, but it was the first of my chance steps into Earth Expansion.

I took up his suggestion, looked into nuts, and found that there was indeed scope for development in the production of nuts. At that time, nuts like pecans, pistachios, and macadamias were unknown in

## • XI • How I got involved with Earth Expansion



Fig 1. Me with the mammoth tooth from a flint deposit. (2020).

commercial trade in Western Australia, and the general public knew nothing of the hundreds of other nut species.

# The WANATCA Years

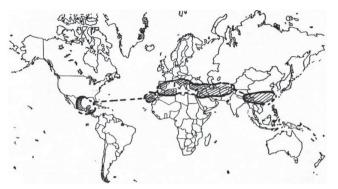
I got together with a few others interested in the topic, and in 1974 we set up the West Australian Nutgrowing Society, which after a few years was widened in scope and renamed WANATCA, the West Australian Nut And Tree Crop Association (Inc). From its first founding, and through its 30-odd year lifetime, WANATCA put out two publications, a quarterly newsletter called Quandong (the name of a local nut plant), and an annual WANATCA Yearbook.

We had a busy time. WANATCA set up publication exchanges with interested sister groups and trade and government organizations all over the world. For the Yearbook we reprinted or translated articles from these sources, and also solicited specially-written articles on topics of interest — as one example, in the first volume (1975) we got an article on "*The Chilghoza Pine, An Important Nut Pine Of The Himalayas*", from staff of the Forest Research Institute in Dehradun, India.<sup>1</sup>

I did a certain amount of research myself into various topics. One which particularly interested me was the distribution of nut trees — where, and under what conditions, different genera and families of nut-bearing plants grew in different parts of the world.

I started plotting these distributions on an outline map of the World, and it soon became obvious that many of these patterns linked land

<sup>1</sup> The WANATCA Files. http://wayback.archiveit.org/1941/20100524190008/http://www.wanatca.org.au/



**Fig 2.** Distribution of Pistacia. From Noel (1986).

areas now widely separated by oceans, as if the plants had once grown over a single area which had been split into pieces by ingress of seas.

Fig. 2 shows a plot of the distribution of Pistacia, the genus which includes the Pistachio nut, and Fig. 3 shows the distribution for Santalum, the sandalwood family (which includes the local Quandong nut).

The technique seemed to work at different levels. At the broadest, that of a family group, it revealed the presence of a former equator, which nowadays we would say was the division between the two great supercontinents of Gondwana and Laurentia.

Other people's maps for the Proteacea family showed they were almost entirely confined to the Southern Hemisphere, while the Pines were Northern Hemisphere. Individual genera, like those of Pistacia and Santalum, clearly lay on different sides of the earlier equator.

While I was working for UWA I had oversight of the specialist libraries of individual science Departments, and one day in the UWA Geology library I came across their copy of the symposium Warren Carey had mounted on Continental Drift.<sup>1</sup> This was my first real contact with what might be called the academic side of Earth Expansion.

So I followed up on Continental Drift, which provided a good explanation of why my nut tree distributions were as they were. A little later I was going through a little book in the Reference section of the main library, which was a sort of compendium of claims in the past about the world, and after the section on "*The Earth is Shrinking*" was one on "*The Earth is Expanding*". That was my first lead to Alfred Drayson's 1859 book, which claimed, among other things, that the Earth had doubled in size during the past.

This was an obscure book, but I managed to get a microfilm copy of it from an American library, on interlibrary loan. Nowadays you can

<sup>&</sup>lt;sup>1</sup> Carey (1958).

#### XI • How I got involved with Earth Expansion

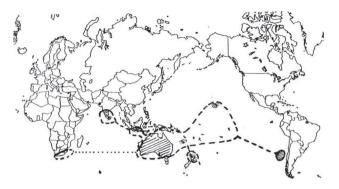


Fig 3. Distribution of Santalum. From Noel (1986).

look the book up on the Web, but this was well before the Internet. I also found out about Antonio Snider's 1858 book which foreshadowed Continental Drift (see Fig. 4). And somewhere I found a reference to the 3000-year-old sacred text of the Parsees, which also had a passage about the Earth expanding.

Anyway, I put together all the stuff I had found about Continental Drift and nut and plant distributions, and in May 1986 presented a paper about it at the 3rd Australasian Conference on Tree and Nut Crops, which was held in Auckland, New Zealand. This paper was printed up in the 1986 WANATCA Yearbook<sup>1</sup>, and since all the Yearbooks were later digitized and archived on the Web, it is available online.

The paper went down well at the Auckland conference, though one participant complained about animal cruelty, saying that I had "stabbed a new sacred cow on every page". I sent a copy of the paper to Warren Carey in Tasmania, who replied graciously.

<sup>1</sup> Noel (1986).

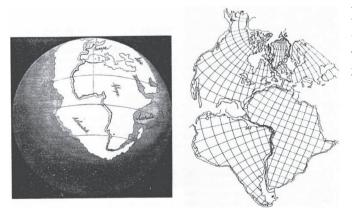


Fig 4. Continental Drift -- before the Atlantic split. From Noel (1986).

Around 1988, Professor Carey visited Perth to give a couple of lectures on Earth Expansion, including one at the UWA Geology Department which I attended. Afterwards, he was kind enough to invite my wife and I to lunch at his hotel, the only time I had close personal contact with him.

At lunch, he was an entertaining host, very pleasant and communicative, but I sensed that he had a developed public persona. Short and dapper in a three-piece suit, he muttered about his meal saying "Not enough fat, not enough fat". He volunteered the information that he had no toes, and told us about his time in Z-Force, the wartime "commando" group, and how he was helping deserving groups in Tasmania.

In 1989, I greatly extended the information I had put forward in the Auckland conference paper, and published it in a book, "*Nuteeriat: Nut Trees, the Expanding Earth, Rottnest Island, and All That* ..."<sup>1</sup>. This was quite well received by the general public, and I was interviewed a couple of times on Perth radio stations, including by the ABC's popular Verity James.

"Nuteeriat" did achieve a fairly good distribution elsewhere in Australia and overseas. Around 1991 I was contacted by one Cliff Ollier<sup>2</sup>, at that time on the staff of the University of New England — he intended to visit Perth and suggested meeting. Unfortunately, he had booked his ticket with one of the new Australian airlines, which promptly collapsed, with the loss of his money.

However, later Cliff and his wife did move to Perth, and he remains a close colleague. Other valued local colleagues include James Maxlow<sup>3</sup>, who put Earth Expansion Tectonics on a sound academic foundation against considerable odds, gaining both Masters and Doctoral degrees in the topic.

# The doldrum years

In the earlier 1990s, I felt that being involved in developing Earth Expansion lore, built up from the earlier Continental Drift concepts, was a quite satisfying and worthwhile area to be in. General public acceptance was still slow in coming, but that is to be expected in any developing field.

A few years later, around the turn of the century, the whole position had soured for me somewhat. The thing was, Earth Expansion was

<sup>&</sup>lt;sup>1</sup> Noel (1989).

<sup>&</sup>lt;sup>2</sup> See also the chapter by Cliff Ollier.

<sup>&</sup>lt;sup>3</sup> See also the chapter by James Maxlow.

being hijacked by the third-class ideas dubbed "Plate Tectonics". Plate Tectonics, with its basis that the surface of the planet was divided up into a discrete number of individual plates, was logically far inferior to Earth Expansion concepts, and yet it gained, and has retained, more and more acceptance in the public eye.

At least, this was the case in most of the Anglophone world. In Russia, and in some of the Eastern European countries, there seemed to be a better appreciation of the virtues of the Earth Expansion approach.

In 2004, I put up a web article, "Fixed-Earth and Expanding-Earth Theories: Time for a Paradigm Shift?" on my AOI.com.au website. This had attracted around 67,000 visits by 2017, which I thought was pleasing. But it needed updating.

In "EP302: The Earth-Expansion Model Part A — The Death of Plate Tectonics", published in 2017, I had tried to find out who had invented Plate Tectonics and its concepts, and how he managed to get them into the current favoured position in the public (and establishment-science) eye. The whole thing is a little fuzzy — if you Google "Plate Tectonics", you will find very little on its origins. I suspect the main culprit was the Canadian geologist John Tuzo Wilson, who evidently had a better lead into public relations than more innovative researchers.

The companion article to this was "*EP303*: The Earth-Expansion Model Part B — Answers to A Hundred Puzzles"<sup>2</sup>. In this I tried to summarize the current state of play with Earth Expansion lore.

# The cause of Earth Expansion

In 2012, I was developing a new model of the Earth's formation and history, which led to explanations of a number of formerly puzzling questions, including that of WHY the Earth was expanding.

This article was published as "Inside The Earth — The Heartfire Model".<sup>3</sup> The "Heartfire" concept stemmed from an interesting facet of cosmology, to do with Neutron Stars.

Neutron Stars are the core parts left behind from a certain class of Supernovas. Most stars follow a prescribed evolutionary path — they first aggregate gravitationally from interstellar matter, then they "ignite" and start fusing their hydrogen, into helium and a range of

<sup>&</sup>lt;sup>1</sup> Noel (2017a).

<sup>&</sup>lt;sup>2</sup> Noel (2017b).

<sup>&</sup>lt;sup>3</sup> Noel (2017c).

heavier elements. These are exothermic processes, producing excess energy which the star radiates off as visible light.

After a steady lifetime of perhaps five or ten billion years, stars then enter an Expansion/Explosion Phase. They blow off half or more of their mass in an expanding sphere of material, which we recognize as Supernovas, Planetary nebulas, Red Supergiants, etc.

Stars of medium mass leave behind a core called a Neutron Star, consisting wholly or mostly of compacted neutrons. Neutrons are components of atomic nuclei, where they are always paired with protons, but these compacted neutrons exist in a different, far more dense form, without protons — free neutrons decay in a few minutes, but when compacted under huge gravitational pressure, their decay is inhibited.

The point here is, that the star cores left behind as Neutron Stars must have existed in the same state before the explosion — star cores must contain compressed neutrons at all stages of their lives. It seemed very logical that all aggregating celestial bodies above a certain mass must contain, at their cores, matter which had been compressed to neutrons by gravitational pressures at the time of aggregation.

In fact, it appears that all planets of the mass of Mars or above started off with neutron cores, and the very slow decay of some "border" neutrons at the surfaces of their cores is responsible for both core heating and planetary expansion. This is supported by the fact that the larger planets show more internal heating than smaller ones, while a medium-size planet like Mars has run out of core neutrons, which is why Mars showed expansion phenomena only for the first billion or so years of its life.

There is a more detailed explanation of the processes in "*EP303*: *The Earth-Expansion Model Part B* — *Answers to A Hundred Puzzles*"<sup>1</sup>, but the vital point as far as Earth Expansion is concerned, is that neutron decay leads to formation of a hydrogen atom which is of enormously greater size than that of the neutron from which it came.

In Noel (2017b) it says, "The diameter of a hydrogen atom is about  $1.06 \ge 10^{-10}$  metres while that of a neutron is about  $1.60 \ge 10^{-15}$  m. That means that their radii are in the ratio of 66,250 to 1, and their volumes in the ratio of 66,250 cubed, 2.875  $\ge 10^{14}$ , or almost 300 million million."

It also says "If all the mass of the Earth was in the form of the compressed neutrons making up a neutron star, the planet would be only 366 metres in diameter. The very slow decay of just a fraction of these compressed neutrons would be ample to swell up the planet to its present size."

<sup>&</sup>lt;sup>1</sup> Noel (2017b).

### • XI • How I got involved with Earth Expansion

Let's make a note of the value of what we can call the N-H Expansion Factor, the amount by which a neutron increases in size if it decays to form a proton and an electron, and these later combine to form a Hydrogen atom:  $2.875 \times 10^{14}$ .

## The Concore Model of the Earth

Applying the principles of core neutron decay to the Earth gave the following picture of the present structure of our planet, the Concore Model (Condensed Neutrons at Core).

The main features of this model, and how they differ from older models, are as follows. There is still the conventional division of the planet into 4 layers. The innermost one, called the Core (older: the Inner Core) lies at the centre, and either consists entirely of compressed neutrons, or is very rich in these.

The Core is not an active zone, but at its outer boundary with the next layer, the Mesolayer (older: the Outer Core), there is a very slow breakdown of core-surface neutrons, initially into protons and electrons. There may also be some leakage of neutrons into the Mesolayer.

The Mesolayer is a very active zone for atomic transmutation, it has been dubbed the Element Kitchen. The first element product from Core leakage is Hydrogen atoms, however under the great pressure and exposure to neutrons, atomic cores will build up into heavier elements.

While heavier and heavier elements are being built up, some will be fissioning into lighter elements and giving off neutrons and other particles. The lower part of the Mesolayer will be a boiling cauldron of activity, with continual building-up and breaking-down of the nuclei

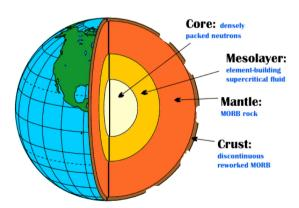


Fig 5. The Concore Model of the Earth. From Noel (2017c). of elements. The final mix will ultimately be determined by thermodynamics, as a consequence of nuclear binding energies and the enormous pressures under which the reactions are taking place.

The next layer out is the Mantle. It consists of fully-cooked elements which are not subject to transmutation, but it does endure tremendously active physical motions as it accommodates to the everexpanding volumes beneath it. These motions are earthquakes. The outer portion, at least, of the Mantle is MORB, the Mid-Ocean Ridge Basalt which appears to underlie all the Crust.

The Crust consists of re-worked MORB. It includes all the familiar sedimentary, volcanic, and metamorphic rocks, also most components of the oceans and the atmosphere. It is the child of geomorphology, erosion, tectonic movements, and weathering.

There is more detail on Concore and the Earth's structure at "XT807: The Concore Model of planet and star interiors"<sup>1</sup>.

The core neutrons in the Concore model will be almost completely suppressed from decay by virtue of their position. But we have seen that a tiny fraction of them may decay into hydrogen atoms, and in doing so, they will increase enormously in volume. It is this mechanism which appears responsible for Earth Expansion and and its consequent after-effects.

To put it into another perspective, it has been calculated that if all the mass of the Earth was in the form of the compressed neutrons making up a neutron star, the planet would be only 366 metres in diameter. We will now show how the very slow decay of just a fraction of these compressed neutrons would be ample to swell up the planet to its present size.

# Doubling the Earth's Radius

Most of those who agree that Earth Expansion has occurred accept that something like 200 million years in the past, the Earth had about half its present radius. We know that all the deep ocean beds, now occupying about half the globe's surface, are younger than 200 million years old — these are new surface, and if the older parts were fitted together to cover the whole of a smaller globe, this would have had about half the current radius.

It just so happens that in his 1859 book<sup>2</sup>, Alfred Drayson suggested that the Earth might once have been half its current size. Fig. 6 shows an original figure from his book — the coloured items have been added.

<sup>&</sup>lt;sup>1</sup> Noel (2017c).

<sup>&</sup>lt;sup>2</sup> Drayson (1959).

#### XI • How I got involved with Earth Expansion

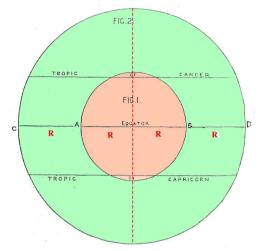


Fig 6. The present Earth enclosing a half-radius older sphere. Based on Drayson (1859).

The centre orange sphere represents the former Earth, of radius R, while the green sphere enclosing it represents today's Earth, of radius 2R.

Standard reference texts will tell you that the current volume of the Earth is about  $1.098 \times 10^{21}$  cubic metres. The old Earth had only one-eighth of this volume, about  $0.137 \times 10^{21}$  cubic metres, so the "new" volume added in the last 200 million years is about  $9.69 \times 10^{20}$  cubic metres. Is it realistic to expect all this new volume to come just from neutron decay, the N-H Expansion Factor?

For the purposes of calculation, let's assume that 200 million years ago, the Earth's core was made up of compressed neutrons, and still had a diameter of 360 metres — no more than 6 metres of the core had by then been converted. How much volume would we gain by converting the outer metre of this core?

Standard calculations will show you that the difference in volume between a sphere of diameter 360 metres and one of diameter 358 metres is about 4.049 x  $10^5$  cubic metres. Swell this out by converting its neutrons to hydrogen atoms, that is, multiply the volume by the N-H Expansion Factor of 2.875 x  $10^{14}$ , and this should give a result of 1.164 x  $10^{20}$  cubic metres, To equal the 200-million-year gain of 9.69 x  $10^{20}$  cubic metres, we would need to convert about 8.325 metres of core radius — still leaving us with a Core over 343 metres in diameter.

Of course this is only a first-approximation calculation, which ignores factors such as that heavier elements formed in the Element Kitchen occupy volumes less than that of combined hydrogen atoms, but it does give, apparently for the first time, a plausible quantitative answer to how the Earth could double its size over geological time.

# About the Contributor



**David Noel** was born in 1935, and educated in Britain. He worked at a British manufacturing company for five years, until migrating to Perth, Australia, in 1964. He could be characterized as a "Fixer and Explainer".

In Australia he got a job with the University of Western Australia Library, and worked there for 24 years, at first looking after the scientific books,

but most of the time involved in library automation. After 1988 he worked for himself, in a combination of jobs, including publishing, bookselling, consulting on tree crops, and writing articles on science.

Over the past 40 or so years, he has built up a popular-science website at AOI.com.au, which now contains hundreds of explanatory articles on a big variety of topics. About two-thirds are on space and earth sciences, with the rest a very mixed bag, including items on the workings of human society, plant breeding, nuclear fusion, insect perception, fire control, tornados, economics, Mandarin Chinese, migration, Homer's Odyssey, neutrinos, and a cake recipe.

David has also published five books, mostly intertwined with the AOI articles, culminating in the 2020 publication of "The Oort Cloud", which solves many mysteries (such as Dark Matter) and includes new understandings of gravity, magnetism, atomic structure, black holes, and antimatter.

For many people, the world is full of problems. For some, the world is full of interesting puzzles to solve. David aspires to belong to the second group. This essay was first published as a chapter in the 2020 book, *The Hidden History of Earth Expansion*, which is widely available from good bookshops in both Hardback and Paperback editions, as well as a Google eBook.

The *Hidden History of Earth Expansion* presents the personal histories of some of the most well-known researchers into Earth expansion in 14 original essays. In addition to furnishing us with their personal histories, as they strived to explore the seemingly overwhelming evidence for confirmation of Earth expansion, the authors' highlight areas where further research is required.

The chapters expressly written for the book are:

# Introduction •

The Science Innovators: an historical context	11
Stephen W. Hurrell	

## • Chapter I •

From hunch to serious consideration	89
Hugh G. Owen	

### Chapter II

My Memories and Ideas about the Expanding Earth 105 *Cliff Ollier* 

## • Chapter III •

An insight into self-organizing processes in geology with respect to Earth expansion 131 *Karl-Heinz Jacob* 

## Chapter IV •

Modelling the Earth: a brief history	147
James Maxlow	

• <b>Chapter V</b> • My work on the Expanding Earth Theory <i>Jan Koziar</i>	
• Chapter VI •	
My lifetime adventure with an expanding Earth Stefan Cwojdziñski	
• Chapter VII •	
Orogenesis on a growing Earth Carl Strutinski	
• Chapter VIII •	
From dinosaurs to Earth expansion Stephen W. Hurrell	
• Chapter IX •	
The Problem with Earth expansion <i>John B. Eichler</i>	
• Chapter X •	
A Personal History of Earth Expansion William C. Erickson	
• Chapter XI •	
How I got involved with Earth Expansion David Noel	
• Chapter XII •	

Should Plate Tectonics be replaced by Expanding Earth? 365 Zahid A. Khan and Ram Chandra Tewari

# • Chapter XIII •

The Geotheory of Growing Earth: My Viewpoint of CosmicCore Kernel Transformation385Vedat Shehu

# • Chapter XIV •

Receding Seas of Earth expansion	413
Richard Guy	
References	425
Index	465

- Afshordi, N. Mann, Robert, B. and Pourhasan, R. (2014). The Black Hole at the Beginning of the Time. Scientific American.311 (2) 38-43.
- Ager, D.V. (1986). Migrating fossils, moving plates and an expanding Earth. Modern Geology, 10:377-390.
- Ahmad, F. (1960). Glaciations and Gondwanaland. Geol. Surv. India. Rec. 86, 637-674.
- Ahmad, F. (1990). The bearing of paleontological evidence on the origin of the Himalayas. In: A. Barto-Kyriakidis (Ed). Critical aspects of the Plate Tectonics theory. Theophrastus Publication, Greece. 1, 129-142.
- Aitchinson, J. C. and 4 others. (2007). Shoshonites in southern Tibet record Late Jurassic rifting of a Tethyan intra-oceanic island arc. Jour. Geology. 115, 197-213.
- Alfvén, H. (1942). On the cosmogony of the solar system. Stockholms Observatoriums Annaler, 14, 2–1.
- Alfvén, H. (1954). On the origin of the solar system. Oxford University Press, New York.
- Alfvén, Hannes (1984). Cosmology: Myth or Science? For the Golden Jubilee of the Indian Academy of Sciences, representing a culture which has investigated cosmology for four millennia, edited in Jour. Astrophysics and Astronomy, No. 5, 79-98.
- Alfvén, H. (1992) Cosmology: myth or science? IEEE transactions on plasma science, vol. 20, no. 6, pp. 590–600.
- Alfvén, H. Arrhenius, G. (1972). Origin and evolution of the earth-moon system. The Moon, 5(1-2), 210–230.
- Alfvén, H. Arrhenius, G. (1976). Evolution of the solar system. NASA. Document number NASA-SP-345.
- Ali, J.R. and Aitchinson, J.C. (2005). Greater India. Earth Science Review, 72, 169-188.
- Allaby, M. (2013). A Dictionary of Geology and Earth Sciences. ISBN-13: 978-0199653065.

- Amirmardfar, R. (2012). Relationship Between Gravity and Bio-Evolution - The Increasing Gravity Theory. In Boschi, Cwojdzinski & Scalera - editors (2012). The Earth expansion evidence – A Challenge for Geology, Geophysics and Astronomy.
- Anderson, D.L. Yu-shen zhang, Tanimoto T. (1992). Plume heads, continental lithospere, flood basalts and tomography. W: Storey B. Alabaster T. Pankhurst R.J. (eds.): Magmatism and the Causes of Continental Break-up. Geol. Soc. Special. Publ. 68: 99-124.
- Anderson, S.F. et al. (1999). Mapping low density galactic: third helium Lyman-alpha forest. Astronomic . 117, 56-62. DOI: 10.1086/300698; e-print: astro-ph/9808105 | PDF.
- Antoshkina, A. Königshof, P. (2008). Lower Devonian reef structures in Russia: An example from the Urals. Facies. Doi: 10.1007/s10347-008-0135-7.
- Aretz, M. Webb, G.E. (2003). Western European and eastern Australian Mississippian shallow-water reefs: A comparison. In: Proceedings of the XVth International Congress on Carboniferous and Permian Stratigraphy, Utrecht, The Netherlands, 10-16 August, 2003 (Ed. T.E. Wong), Roy. Ned. Acad. Arts Sci. 433-442.
- Armijo, R. (1984). Quaternary extension of the Tibet plateau: field observation and technical implication. International Symposium Geology Himalayas.2, 17 (abstract).
- Arrhenius, G. De, B. R. & Alfvén, H. (1974). Origin of the ocean. In The Sea, volume vol. 5 (pp. 839–861). Wiley New York, NY.
- Badham, J.P.N. (1982). Strike-slip orogens an explanation for the Hercynides. J. Geol. Soc. London, 139, 493-504.
- Barcelo, C. Liberati, S. Sonego, S. Visser, M. (2009). Black Stars, Not Holes. Scientific American 301 February 46-52.
- Barnett, C.H. (1962). A suggested reconstruction of the land masses of the Earth as a complete crust. Nature, 195 (4840), 447-448.
- Becker, G. (1910). Age of the Earth. The Smithsonian institution, Washington.
- Beaudette, C.G. (2002). Excess Heat: Why Cold Fusion Research Prevailed. Oak Grove Press South Bristol, ME.
- Beloussov, V.V. (1979). Why don't I accept Plate Tectonics? EOS, 207-211.
- Berhe, S.M. (1999.) Ophiolites in Northeast and East Africa: implications for Proterozoic crustal growth. (London: Journal of the London Geological Society; V. 147; No. 1, 51-57.

- Bird, P. (2003). An updated digital model of plate boundaries. Geochemistry. Geophysics. Geosystem. 52, doi 10.1029/2001 GC 000252.
- Blackett, P.M.S., Bullard, E., Runcorn, S.K. (eds.) (1965). A Symposium on Continental Drift. The Royal Society, London, x +323 pp.
- Blinov, V.F. (1973). On the hypothesis of Earth's expansion. (In Russian). FizikaZemli 1, 27-35.
- Bogolepow (1930), Die Dehnung de Lithoshare, Zeit, dt, geol. Ges., 82: 206-228.
- Boucot. J. and Gray, J. (1987). The Tethyan concept during the Paleozoic. In: K.G. McKenzie (Ed).Shallow Tethys 2. A. A. Balkema, Rotterdam, 31-50.
- Bouilhol, P. Jagoutz, O. Hanchar, J. M. and Dudas, F.O. (2013). Dating the India-Eurasia collision through arc magmatic records. Earth Planet Science Letter. 366, 163-175.
- Boschi, Cwojdzinski & Scalera editors (2012). The Earth Expansion Evidence: A Challenge for Geology, Geophysics and Astronomy. Selected Contributions to the Interdisciplinary Workshop held in Erice, Sicily, Italy, 4-9 October 2011 at the Ettore Majorana Foundation and Centre For Scientific Culture.
- Brezinski, D.K. Cecil, C.B. Skema, V.W. Stamm, R. (2008). Late Devonian glacial deposits from the eastern United States signal an end of the mid-Paleozoic warm period. Palaeogeogr. Palaeoclim. Palaeoecol. 268, 143-151.
- Bridges, L.W. (2002). Our expanding Earth. The ultimate cause. Oran V. Siler Printing. Denver Colorado.
- Brownlee, R. & Cox, A. (1961). Early solar evolution. Sky and Telescope, (pp. 252–256).
- Brosske (1962). Wachst die Erde mit Naturkatastrophen? Die 'Expansions-Theorie' (Does the Earth grow with natural catastrophes? The expansion theory.). 'Sanus' L. Brosske, Abtlg. Verlag, Dusseldorf-Benroth 41.
- Brunnschweiler, R.O. (1983). Evolution of Geotectonic Concepts in the Past Century. In: Carey, S.W. (ed.): Expanding Earth Symposium. Sydney 1981, University of Tasmania, 9-15.
- Buchan, K.L. Ernst, R.E. (2004). Diabase dyke swarms and related units in Canada and adjacent regions. Geological Survey of Canada Map 2022A, scale 1:5,000,000, accompanying report 39 pp.
- Bullard, E. (1975). The emergence of plate tectonics: a personal view. Annual Review of Earth and Planetary Sciences, 3(1), 1-31.

- Bullard, E.B. Everett, J.E. and Smith, A.G. (1965). The fit of the continents around the Atlantic. Philosophical Transaction of the Royal Society of London, A258, 41-51.
- Burrett, C., Berry, R. (2000). Proterozoic Australia—Western United States (AUSWUS) fit between Laurentia and Australia, Geology 28, 103-106.
- Carey, S.W. (1955). Wegener's South America–Africa Assembly, Fit or Misfit? Geological Magazine, 92(3), 196-200. doi:10.1017/S0016756800063548.
- Carey, S.W. (1958). The tectonic approach to continental drift. In: Carey S. Warren (Ed). Continental Drift A Symposium University of Tasmania, Hobart 177-355. Reprinted 1959.
- Carey, S.W. (1961). Palaeomagnetic evidence relevant to a change in the Earth's radius (a reply to Cox & Doell). Nature, 190 (4770), 36-36.
- Carey, S.W. (1976). The Expanding Earth. Developments in Geotectonics, 10, Elsevier, Amsterdam.
- Carey, S.W. (1978). A philosophy of the Earth and Universe. Papers and Proceedings of the Royal Society of Tasmania, 112, 5-19.
- Carey, S.W. (Editor) (1983). The Expanding Earth. A Symposium (Ed. S.W. Carey), University of Tasmania.
- Carey, S.W. (1983). Tethys and her forebears. In: The Expanding Earth. A Symposium (Ed. S.W. Carey), University of Tasmania, 169-187.
- Carey, S.W. (1988). Theories of the Earth and Universe: A History of Dogma in the Earth Sciences. Stanford University Press, Stanford, California, xviii+413 pp. ISBN 08047 1364 2.
- Carey, S.W. (1996). Earth, Universe, Cosmos. University of Tasmania, Hobart, pp. 204.
- Carey, S.W. (2000). Earth, Universe, Cosmos. 2nd Edition. University of Tasmania, Hobart.
- Cataldi, G. & D., Straser, V. (2016). Solar activity correlated to the M7.0 Japan earthquake occurred. At New Concepts in Global Tectonics Journal, V. 4, No. 2, p. 79-85.
- CGMW & UNESCO (1990). Geological Map of the World. Commission for the Geological Map of the World, Paris.
- Chatterjee, S., Hotton III, N. (Editors) (1992). New Concepts in Global Tectonics. Texas Tech University Press. ix+ 449 pp.
- Chatterjee, S., Scotese, C.R. (2010). The wandering Indian plate and its changing Biogeography during the Late Cretaceous-Early Tertiary period. In: S. Bandyopadhyay (Ed). New Aspects of Mesozoic Biogeography. Springer-Verlag, Germany, 105-126.

- Chatterjee, S., Bajpai, S. (2016). India's northward drift from Gondwana to Asia during the Late Cretaceous-Eocene. Proc. Indian National Science Academy, 82, 479-487.
- Chatterjee, S., Goswami, A. Scotese, C.R. (2013). The longest voyage: Tectonic, magmatic and paleoclimatic evolution of the Indian plate during its northward fright from Gondwana to Asia. Gondwana Research, 23,238-267.
- Choi, D.R. (2010). The January 2010 Haiti Seismic Disaster Viewed from the Perspective of the Energy Transmigration Concept and Block Tectonics. NCGT Newletter, 54,. 36-54.
- Choi, D.R. Maslov, L. (2010). Global seismic synchronicity. NCGT Newletter, 55, 66-74.
- Choi, D.S. Showman, A.P. Brown, R.H. (2009). Cloud features and zonal wind measurements of Saturn's atmosphere as observed by Cassini/VIMS. J. Geophys. Res. 114, E04007. Doi: 10.1029/2008JE003254.
- Ciechanowicz, S., Koziar, J. (1994). Possible relation between Earth expansion and dark matter. In: F. Selleri, M. Barone (eds.), Proceedings of the International Conference "Frontiers of Fundamental Physics" (Olympia, Greece, 27–30 September, 1993). Plenum Press, New York and London, pp. 321–326.
- Close, F. (2004). Particle Physics, a very short introduction. (Oxford: Oxford University Press. 160. ISBN 0-19 280434-0.
- Colbert, E.H. (1973). Continental drift and the distributions of fossil reptiles. In: D.H. Tarling and S.K. Runcorn (Eds). Implications of continental drift to the Earth Sciences. Academic Press, 393-412.
- Colbert, E.H. (1984). Mesozoic reptiles: India and Gondwanaland. Indian Journal Science, 11, 25-37.
- Colpron, M., Nelson, J.L. (2009). A Palaeozoic Northwest Passage: incursion of Caledonian, Baltican and Siberian terranes into eastern Panthalassa, and the early evolution of the North American Cordillera. Geol. Soc. London, Spec. Publ. 318/1, 273-307. Doi: 10.1144/SP318.10.
- Condie, K.C. (1997). Plate tectonics and crustal evolution. Fourth Edition, (Oxford: Butterworth-Heinneman, An Imprint of Elsevier Science Linacre House, Jordan Hill, Oxford OX2 BDP 200 and Wheeler Road, Burlington, MA, USA. 282.
- Copper, P. (2002). Reef development at the Frasnian/Famennian mass extinction boundary. Palaeogeogr. Palaeoclimat. Palaeoecol. 181, 27-65.

- Copper, P. Scotese, C.R. (2003). Megareefs in Middle Devonian supergreenhouse climates. Geol. Soc. Am. Spec Paper 370, 209-230.
- Cox, C.B. (1975). Distribution of Triassic tertapods families. In: D.H.Tarling and S. K. Runcorn (Eds). Implications of continental drift to the Earth Sciences. Academic Press, 369-371.
- Crawford, A.R. (1979). Gondwanaland and the Pakistan Region. Pp. 103-110 in Geodynamics of Pakistan, Ed. A. Farah and K.A. De Jong. Geo1ogical Survey of Pakistan, Quetta.
- Creer, K.M. (1965). An expanding Earth? Nature, London 205, 539-544.
- Cwojdziński, S. (1995) Recenzja: R.Dadlez, W.Jaroszewski. Tektonika. Wyd. Nauk. PWN. Prz. Geol. 43, 3: 255 - 258. /Review of the book R.Dadlez, W.Jaroszewski. Tektonics. Sci Publ.PWN/.
- Cwojdziński, S. (2001) Czy mo?liwa jest dyskusja naukowa w geotektonice. Przeg. Geol. 49, 10/1: 856 857 / Is the discussion in geotectonics possible ? Geol. Rev. 49. 10/1: 856-857.
- Cwojdziński, S. (2003). The Tectonic Structure of the Continental Lithosphere Considered in the Light of the Expanding Earth Theory -A Proposal of a New Interpretation of Deep Seismic Data. Polish Geol. Inst. Spec. Papers, 9, 1-80.
- Cwojdziński, S. (2004). Mantle plumes and dynamics of the Earth interior towards a new model. Prz. Geol. /Geol. Review 52.8/2:817 826.
- Cwojdziński, S. (2012). Geological Evolution of the Sudety Mts. (Central Europe) on the Expanding Globe. In: The Earth Expansion Evidence, A challenge for geology, geophysics and astronomy. Selected Contribution to the Workshop, held in Erice, Sicily, Italy (4-9 October 2011). 263-273. Post-conference publication edited by GiacarloScalera (editor in chief), EnzoBoschi, and Stefan Cwojdziński. Rome, 492.
- Cwojdziński, S. (2016). History of a discussion: selected aspects of the Earth expansion v. plate tectonics theories. Geological Society, London, Special Publications, 442, SP442-24.
- Cwojdziński, S., Koziar, J. (1995) Konferencja mi?dzynarodowa -Zagadnienia ekspanduj?cej Ziemi. Wrocław-Sosnówka, 14-17.11.1994. Prz.Geol. 43, 4: 349 - 351.
- Czechowski, L. & Leliwa-Kopystynski, J. (2013). Remarks on the Iapetus' bulge and ridge. Earth Planets Space, 65, 929-934. Doi: 10.5047/eps.2012.12.008.
- Daly, R.A. (1917). Metamorphism and its phases. Geol. Soc. Am. Bull. 28, 375-418.

- Davydov, V.I. (2016). Biotic paleothermometry constrains on Arctic plates reconstructions: Carboniferous and Permian (Zhokhov Island, De-Longa Group Islands, New Siberian Archipelago. Tectonics, 35, 2158-2170. Doi: 10.1002/2016TC004249.
- Dearnley, R. (1965). Orogenic fold-belts, convection and expansion of the Earth. Nature, 206 (4991), 1284-1290.
- De Celles, P.G. Kapp, P. Gehrels, G. Ding, L. 2014. Paleocene-Eocene foreland basin evolution in the Himalaya of southern Tibet and Nepal: Implications for the age of initial India-Asia collision. Tectonics, 33, 824-849.
- De Hilster, D. (2008). The Growing Earth. p. 24. At: <www.dehister.com/docs/TheGrowingEarth.ppt>, 77.
- De Lury, J.S. (1931). The auto-traction hypothesis of crustal dynamics and mechanics. Science (No. 1900), 73, 590.
- De Lury, J.S. (1941). Correlation of schistosity and tectonic theory. Am. J. Sci. 239, 57-73.
- Dewey, J.F. (2015). A harbinger of plate tectonics: a commentary on Bullard, Everett and Smith (1965) 'The fit of the continents around the Atlantic'. Phil. Trans. R. Soc. A, 373(2039), 20140227.
- Dewey, F., Bird, J.M. (1970). Plate Tectonics and geosynclines: Tectonophysics, 10, 624-638.
- Dewey, J.F. Shackleton, R.M. Chang C. Sun Yin. (1988). The tectonic evolution of the Tibetan plateau: Phil. Trans. Royal Soc. London, 379-413.
- Dickins, J.M. (1994). The nature of the oceans or Gondwanaland, fact and fiction. In: Gondwana Nine. A. A. Balkema, Netherland, 387-396.
- Dietz, R.S. (1961). Continent and Ocean Basin Evolutionby Spreading of the Sea-Floor. Nature, London 190, 854-857.
- Dietz, R.S. Holden, J.C. (1970). Reconstruction of Pangea: break-up and dispersion of continents. Permian to Recent.J.Geophys.Res. 75: 4,939-4,956.
- Dilek, Y. and Robinson, P.T. (2003). Ofiolites in Earth History: Geological Society of London Special Publication 218 edited by Dilek, Y.& Robinson, P. T. 723 p.
- Dilek, Y. Shallo, M. and H. Furnes. (2005). Rift-drift, seafloor spreading and subduction tectonics of Albanian ophiolites. International Geology Review V. 47. (New York: Taylor & Francis Group. 147-176.
- Dimitriev, L.V. Vinogradov, A.P. and Udentsev, G.B. (1971). Petrology of ultrabasic rocks from rift zones of The Mid-Indian Ocean Ridge. Philosophical Transactions of the Royal Society of London. Series A

Mathematical and Physical Sciences, V. 268, No. 1192. A discussion on Petrology of igneous and Metamorfic rocks from the Oceanic Flore. (London: The Royal Society,). 403-408.

- Ding, L., Maksatbek, S., Cai, F.L., Wang, H.Q., Song, P.P., Ji, W.Q., Zhang, L.Y., Mohammad, Q., Upendra, B. (2017). Processes of initial collision and suturing between India and Asia. China Earth Sciences, 60, 635-657.
- Doglioni, C., Green, D.H., Mongelli, F. (2005). On the shallow origin of hotspots and the westward drift of the lithosphere. Geol. Soc. Am. Spec Paper 388, 735-749. Doi: 10.1130/2005.2388(42).
- Doglioni, C., Carminati, E., Cuffaro, M., Scrocca, D. (2007). Subduction kinematics and dynamic constraints, Earth-Science Reviews 83, 125– 175.
- Doglioni, C., Carminati, E., Crespi, M., Cuffaro, M., Penati, M., Riguzzi, F. (2015). Tectonically asymmetric Earth: From net rotation to polarized westward drift of the lithosphere. Geosci. Frontiers, 6, 401-418.
- Dorschner, J. (1986). Planeten Geschwister der Erde? Urania Verlag, Leipzig, 128p.
- Dumoulin, J.A., Harris, A.G., Gagiev, M., Bradley, D.C., Repetski, J.E. (2002). Lithostratigraphic, conodont, and other faunal links between lower Paleozoic strata in northern and central Alaska and northeastern Russia. Geol. Soc. Am. Spec. Paper 360, 291-312.
- Drayson, A. (1859). The Earth we inhabit, its past, present, and probable future.
- du Toit, A.L. (1937) Our Wandering Continents: An Hypothesis of Continental Drifting, Oliver & Boyd, London, UK.
- Dziewoński, A.M., Anderson, D.I. (1984). Seismic tomography of the Earth's interior. American Scientist. 72: 483-494.
- Egyed, L., (1956). Determination of changes in the dimensions of the Earth from palaeogeographical data. Nature, 178, n.4532, 534-534.
- Egyed, L., (1957). A new dynamic conception of the internal constitution of the Earth. Geol. Rundsch. B. 46, p. 101–121.
- Eichler, J.B. (2011). A New Mechanism for Matter Increase Within the Earth. Nexus, April-May, 43-48; 82.
- Eichler, J.B. (2015). Rhetoric and paradigm change in science: Three case studies. Master's thesis, University of Arkansas at Little Rock.
- Eichler, J.B. (In press). An Infinite Universe.

- Eisbacher, G.H. (1983). Devonian-Mississippian sinistral transcurrent faulting along the cratonic margin of western North America A hypothesis. Geology, 11, 7-10.
- Eisenhower, D. (1961). President Dwight Eisenhower Farewell Address. https://www.c-span.org/video/?15026-1/president-dwight-eisenhower-farewell-address.
- Elbeze, A.C. (2013). On the existence of another source of heat production for the earth and planets, and its connection with gravitomagnetism. Published online: http://www.ncbi.nlm.nih.gov/pmc/articles/PMC3825064/ p.18
- Ellis, M. Watkinson, A.J. (1987). Orogen-parallel extension and oblique tectonics: the relation between stretching lieations and relative plate motions. Geology, 15, 1022-1026
- Elliston, J. (2003). Professor S.W. Carey's struggle with conservatism. In Scalera, G and Jacob, K-H. (Editors) 2003. Why Expanding Earth? A book in honour of Ott. Christoph Hilgenberg. INGV publisher Roma 97-114. (a reprint from Newsletters. The Australian Geologist, 125).
- England, P. Houseman, G. Sonder, L. (1985). Length scales for continental deformation in convergent, divergent, and strike-slip environments: analytical and approximate solutions for a thin viscous sheet model. J. Geophys. Res. 90 (No. B5), 3551-3557
- England, P. Jackson, J. (1989). Active deformation of the continents. Earth Planet. Sci. Ann. Rev. 17, 197-226.
- Erickson, F.P. (2008). Absolute space, absolute time and absolute motion. 2678. Publisher: Xlibris, ISBN: 978-1599261171.
- Erickson, W.C. (1980). Orgonomic Geophysics: The Earth as an Orgonotic System. Unpublished but posted online at Erickson (2001).
- Erickson, W.C. (1982). Necessary Giants: Gravity and the Evolution of Dinosaurs. Unpublished.
- Erickson, W.C. (1985). Rogue Scientist from Down Under. Unpublished but posted online at Erickson (2001).
- Erickson, W.C. (1988). Ever Since Wegener: A Brief History of the Expanding Earth Hypothesis. Unpublished but posted online at Erickson (2001).
- Erickson, W.C. (1989). Bipedal Hopping and the Origin of Dinosaurs. Unpublished but posted online at Erickson (2001).
- Erickson, W.C. (1990). On the Origin of Dinosaurs and Mammals. Unpublished but posted online at Erickson (2001).
- Erickson, W.C. (2001). Bill Erickson's Earth Science Web Page. https://www.frontier-knowledge.com/earth

- Ernst, W.G. (1971). Metamorphic zonations on presumably subducted lithospheric plates from Japan, California and the Alps. Contrib. Min. Petr. 34, 43-59.
- Ernst, W.G. (1973). Blueschist metamorphism and P-T regimes in active subduction zones. Tectonophys. 17,255-272.
- Ernst, W.G. (1993). Metamorphism of Franciscan tectonostratigraphic assemblage, Pacheco Pass area, east-central Diablo Range,, California Coast Ranges. Geol. Soc. Am. Bull. 105, 618-636.
- Eskola, P. (1939). Die metamorphen Gesteine. In: Die Entstehung der Gesteine. Ein Lehrbuch der Petrogenese. (Ed. C.W. Correns), Julius Springer, Berlin (Reprint 1970), 263-407.
- Evans, J.V. (1958). Insect distribution and continental drift. 134-141. In Carey (1958).
- Ewing, M., Heezen, B.C. (1956). Some problems of Antarctic submarine geology. Geophys. Monogr, 1(462), 75-81.
- Fairbridge, R.W., (1964). Thoughts about an expanding globe. In: Subramanion, A.P. and Balakrishna, S. (eds.): Advancing Frontiers in Geology and Geophysics. Osmania University Press, Hyderabad, 59-88.
- Farley, K.A. Neroda, E. (1998). Noble Gases in the Earth's Mantle. Annual Review of Earth and Planetary Sciences.Vol. 26: 189-218 From:

http://www.annualreviews.org/doi/abs/10.1146/annurev.earth.26.1.189

- Felt, H. (2012). Soundings: The story of the remarkable woman who mapped the ocean floor. ISBN: 978-0-8050-9215-8.
- Fernandez, M.S. Khosla, A. (2015). Para taxonomic review of the Upper Cretaceous dinosaurs eggshell belonging to the family Megaloolithidae from India and Argentina. Historical Biology, 27, 158-180.
- Ferry, J. (1992). Regional metamorphism of the Waits River Formation, Eastern Vermont: delineation of a new type of giant metamorphic hydrothermal system. J. Petr. 33, 45-94.
- Fleck, L. (1981). Genesis and development of a scientific fact. University of Chicago Press.
- Forsyth D., Uyeda, S. (1975). On the Relative Importance of the Driving Forces of Plate Motion, Geophysical Journal of the Royal Astronomical Society 43, 163-200.
- Fox, S.W., Dose, K. (1977). Molecular Evolution and the Origin of Life (Revised ed.). Marcel Dekker, New York, 370 pp.

- Fox, S.W, Harada, K., Kendrick, J. (1959). Production of spherules from synthetic proteinoid and hot water: Science 129: 1221-1223.
- Frankel, H. (2012). The Continental Drift Controversy. A Four Volume Set. Cambridge University Press.
- Frisch, W. Meschede, M. (2005). Plattentektonik. Kontinentverschiebung und Gebirgsbildung.Wissenschaftliche Buchgesellschaft, Darmstadt, 196p.
- Galilei, G. (1638). Two New Sciences. Holland.
- Ganapathy, R. Keays, R. R. Laul, J. & Anders, E. (1970). Trace elements in Apollo 11 lunar rocks: Implications for meteorite influx and origin of moon. Geochimica et Cosmochimica Acta Supplement, vol. 1, p. 1117.
- Ganapathy, R. & Anders, E. (1974). Bulk compositions of the moon and earth, estimated from meteorites. In Lunar and Planetary Science Conference Proceedings, vol. 5, pp. 1181–1206.
- Gansser, A. (1973). Facts and theories on the Andes. J. Geol. Soc. London, 129, 93-131.
- Gansser, (1991). Facts and theories on the Himalayas. Eclogie. Geol. Helv. 84, 33-59.
- Gapais, D. Le Corre, C. (1980). Is the Hercynian belt of Brittany a major shear zone? Nature, 288 (No. 5791), 574-576.
- Garzanti, E. Hu, X. (2014). Latest Cretaceous Himalayan tectonics: Obduction, collision or Deccan related uplift? Gondwana research, doi: 10.1016/j.gr.2014.1003.1010.
- Gibbons, A. S. and 4 others. (2015). A tectonic model reconciling evidence for the collisions between India, Eurasia and intra-oceanic arcs of the central-eastern Tethys.Gondwana research, doi: 10.1016/ j.gr.2015.1001.1001.
- Gilliland, W.N. (1964). Extension of the theory of zonal rotation to explain global fracturing. Nature, 202, 1276-1278
- Gold, T. (1987). Power from the Earth. Dent, London. Pp. 208.
- Gold, T. (1988). Das Jahrtausend des Methans. Die Energie der Zukunft – unerschöpflich, umweltfreundlich.Econ Verlag Düsseldorf, Wien, 256p
- Gold, T. (1989). New ideas in science. J. Sci. Explor. 3/2, 103-112
- Gong, E. Zhang, Y. Guan, C. Chen, X. (2012). The Carboniferous reefs in China. J. Palaeogeogr. 1, 27-42. Doi: 10.3724/SP.J.1261.2012.00004.

- Goswami, A. and 4 others. (2013). A troodontid dinosaur from the latest Cretaceous of India. Nature Communications, 4, 1-5.
- Glenn, W. (1982). The road to Jaramillo. Critical years of the revolution in Earth Science. Stanford University Press. 459 pp.
- Greenfield, J. (1974). Wilhelm Reich vs. the U.S.A. W.W. Norton & Company, New York, 380 pp.
- Gurnis, M. Hall, C. Lavier, L. (2004). Evolving force balance during incipient subduction. Geochemistry Geophysics Geosystem, 5, 1-31.
- Gutenberg, B. (1951). Internal constitution of the Earth, volume 7. Dover Publications Inc.
- Guy, R. (2005). The Mysterious Receding Seas. ISBN: 978-1413439922
- Gurnis, M. Yang, T. Cannon, J. Turner, M. Williams, S. Flament, N. Müller, R.D. (2018). Global tectonic reconstructions with continuously deforming and evolving rigid plates. Computers & Geosciences, 116, 32-41. Doi: 10.1016/j.cageo.2018.04.007
- Hall, C.E. and 6 others. (2003). Catastrophic initiation of subduction following forced convergence across fracture zones. Earth and Planetary Science Letters, 212, 15-30.
- Hall, R. (1996). Reconstructing Cenozoic SE Asia. In: Tectonic Evolution of SE Asia (Eds. R. Hall, D.J. Blundell), Geol. Soc. London Spec. Publ. 106, 153-184
- Hall, R. (2002). Cenozoic geological and plate tectonic evolution of SE Asia and the SW Pacific: computer-based reconstructions, model and animations. J. Asian Earth Sci. 20, 353-431.
- Hall, R. (2012). Late Jurassic-Cenozoic reconstructions of the Indonesian region and the Indian Ocean. Tectonophys. 570-571, 1-41. Doi: 10.1016/j.tecto.2012.04.021.
- Hallam, A. (1983). Great Geological Controversies. Oxford University Press.
- Hambry, M. J. & Harland, W. B. eds. (1981). Earth's Pre-Pleistocene glacialrecord. Cambridge: Cambridge University Press, London.
- Hanmer, S. Vigneresse, J.L. (1981). Mis en place de diapirs syntectoniques dans la chaîne hercynienne: Exemple des massifs leucogranitiques de Locronan et de Pontivy (Bretagne Centrale). Bull. Soc. Geol. France, S7-XXII/2, 193-202. Doi: 10.2113/gssgfbull.S7-XXII.2.193
- Hamilton, W.B. (1979). Tectonics of the Indonesian Region, US Geological Survey Professional Paper 1078. United States Government Printing Office, Washington, DC, ix + 345 pp.

- Hamilton, W.B. (2011). Plate Tectonics began in neoproterozoic time, and plumes from deep mantle have never operated. Lithos, vol. 123, no. 1-4, pp. 1–20.
- Hamilton, W.B. (2019). Toward a myth-free geodynamic history of Earth and its neighbors, Earth-Science Reviews 198, 102905.
- Harrison, C.G.A. (2016). The present day number of tectonic plates. Earth, Planet and Space, 68, doi: 10.1186/s40623-016-0400-x.
- Heezen, B.C., (1959a). Geologie sous-marine et deplacements des continents. Colloques Internationaux du Centre National de la Recherche Scientificue, N° LXXXIII, Paris, 295-302.
- Heezen, B.C., (1959b). Paleomagnetism, continental displacements, and the origin of submarine topography. International Oceanographic Congress. Reprints of Abstracts: Am. Assoc. Advance. Sci.
- Heezen, B.C. (1960). The rift in the ocean floor. Scientific America, 203, 98-110.
- Heezen, B.C., Ewing, M. (1961). The mid-oceanic ridge and its extension through the Arctic Basin: Geology of the Arctic.
- Heezen, B.C., Tharp, M. (1965). Tectonic fabric of the Atlantic and Indian Oceans and continental drift. Philosophical transactions of the Royal Society of London. Series A, Mathematical and Physical Sciences, 258(1088), 90-106.
- Heezen, B.C., Tharp, M. (1966). Physiography of the Indian Ocean.
- Heirtzler, J.R. (1977). A Minority View in Geophysics, Science 196, 778.
- Hess, H.H. (1962). History of Ocean Basins. In Engel, A.E.J. James, H.L. and Leonard, B.F. (Editors). Petrologic Studies. A volume in honour of A.F.B. Boddington. Geological Society of America 599-620.
- Herndon, J.M. (2005). Whole-Earth decompression dynamics. Curr. Sci. 89/11, 1937-1941.
- Herndon, J.M. (2011). Geodynamic basis of heat transport in the Earth. Curr. Sci. 101/11, 1440-1450.
- Hilgenberg, H. (2003). The life and work of Ott Christoph Hilgenberg: as seen by his daughter, Helge Hilgenberg. In Scalera, G., Jacob, K-H., (Editors) (2003). Why Expanding Earth? A book in honour of Ott Christoph Hilgenberg. INGV publisher Rome. 465 pp with extensive bibliography.
- Hilgenberg, O.C. (1933). Vom Wachsenden Erdball. (On Growing Earth) Berlin Giessmann und Bartsch 56 pp.
- Hilgenberg, O.C. (1933/2003). The Formation and development of Earth: contraction or expansion. In: Why Expanding Earth? (Eds)

Scalera, G. Jacob, K. Proceedings of the Lautenthal Colloquium held on May 26, 2001 in honor of Ott Christoph Hilgenberg. Rome (2003).

- Hilgenberg, O.C. (1960?/2003). The formation and development of the Earth: contraction or expansion? (Fragments from the last unpublished manuscript). In Giancarlo Scalera, and Karl-Heinz Jacob (eds): Why Expanding Earth? A book in honour of O.C. Hilgenberg. Proceedings of the Lautenthal Colloquium, held on May 26, 2001. INGV publisher Rome, 53-64.
- Hilgenberg, O.C. (1962). Rock magnetism and the Earth's palaeopoles. Geofisica pura e applicata, 53(1), 52-54.
- Hilgenberg, O.C. (1966). Die Paläogeographie der expandierenden Erde vom Karbon bis zum Tertiär nach paläomagnetischen Messungen. Geologische Rundschau, 55(3), 878-924.

Hilgenberg, O.C. (1967/2015). Why Earth expansion? Rheologic evidence of the Earth's expansion. https://www.dinox.org/publications/Hilgenberg1967.pdf

- Hilgenberg, O.C. (1974). Geotektonik, neuartig gesehen. Geotektonische Forschungen (Geotectonic Research), 45, Schweizerbartsche Verlagsbuchhandlung, Stuttgart, 194p.
- Hodgin, R.C. (2008). NASA snaps photo of remote planet. Information by (November 13, 2008). At: http://www.tgdaily.com/trendwatchfeatures/40192-nasa-snaps-photo-of-remote-planet-25-light-yearsaway-using-visible-light-
- Holland, H.D. (1984). The Chemical Evolution of the Atmosphere and Oceans. Princeton, N.J.: Princeton University Press.
- Hole, M. J. & Natland, J. H. (2019). Magmatism in the North Atlantic Igneous Province; mantle temperatures, rifting and geodynamics. Earth Science Reviews, [Earth\_2018\_391]. https://doi.org/10.1016/j.earscirev.2019.02.011
- Holmes, A. (1913). The Age of the Earth.
- Holmes, A. (1931). Radioactivity and Earth Movements. Transactions of the Geological Society of Glasgow, 18, 559-606, 1931, https://doi.org/10.1144/transglas.18.3.559.
- Holmes, A. (1944). Principles of Physical Geology. Thomas Nelson, xii+532, reprinted 1945, revised and expanded 1965.
- Holmes, A. (1965). Principles of Physical Geology. Second edition. Nelson, London, pp.1288.
- Holmes, D., Holmes, A. (1978). Principles of Physical Geology. Third edition.

- Hooft, G. (2007). The conceptual basis of quantum field theory. In: The Oxford Handbook of Philosophy and physics. (Ed. Robert Batterman, p. 661-729).
- Hoshino M. (1998). The Expanding Earth: Evidence, Causes and Effects. Tokai University Press, 295 pp.
- Hu, X. and 5 others. (2016). The timing of India-Asia collision onset Fact, theories, controversies. Earth Science Review, 160, 264-299.
- Huismans, R.S., Beaumont C. (2014) Rifted continental margins: The case for depth-dependent extension, Earth and Planetary Science Letters 407 148-162.
- Hurrell, S.W. (1994). Dinosaurs and the Expanding Earth. One-off Publishing, 222 pp. ISBN 0952260301
- Hurrell, S.W. (2011). Dinosaurs and the expanding Earth: One explanation for the gigantic sizes of some pre-historic life. U.K.: One off, 3rd edition. ISBN 9780952 26037 0
- Hurrell, S.W. (2011). Ancient life's gravity and its implications for the expanding Earth. (Extended abstract). In Extended Abstracts of the 37th Interdisciplinary Workshop of International School Geophysics. Sicily. "The Earth Expansion Evidence: A challenge for Geology, Geophysics and Astronomy" Volume: Pre-conference book Extended abstracts. DOI: 10.13140/2.1.1522.4643.
- Hurrell, S.W. (2012). Ancient Life's Gravity and its Implications for the Expanding Earth. In The Earth expansion evidence – A Challenge for Geology, Geophysics and Astronomy - Selected Contributions to the Interdisciplinary Workshop of the 37th International School of Geophysics. Aracne Editrice, Roma. https://www.earth-prints.org/handle/2122/8838
- Hurrell, S.W. (2014). A New Method to Calculate Palaeogravity Using Fossil Feathers. NCGT Journal, v. 2, no. 3, September, 2014. p 29-34.
- Hurrell, S.W. (2017). Early speculations about Earth expansion by Alfred Wilks Drayson (1827-1901) and William Thorp (1804-1860). https://dinox.org/hurrell2017
- Hurrell, S.W. (2018). A palaeogravity calculation based on weight and mass estimates of Giraffatitan (=Brachiosaurus) brancai. https://dinox.org/hurrell2018a
- Hurrell, S.W. (2019a). Palaeogravity calculations based on weight and mass estimates of four Tyrannosaurus rex specimens. https://dinox.org/hurrell2019a

- Hurrell, S.W. (2019b). A palaeogravity calculation based on weight and mass estimates of Acrocanthosaurus atokensis. http://dinox.org/hurrell2019b
- Hurrell, S.W. (2019c). Palaeogravity calculations based on weight and mass estimates of two Coelophysis bauri specimens. http://dinox.org/hurrell2019c
- Hurrell, S.W. (2019d). A Palaeogravity calculation based on weight and mass estimates of Gigantoraptor erlianensis. http://dinox.org/hurrell2019d

Hurrell, S.W. (2019e). A Palaeogravity calculation based on weight and mass estimates of Ankylosaurus magniventris. http://dinox.org/hurrell2019e

- Hurrell, S.W. (2019f). A Palaeogravity calculation based on weight and mass estimates of Euoplocephalus tutus. http://dinox.org/hurrell2019f
- Hurrell, S.W. (2019g). A Palaeogravity calculation based on weight and mass estimates of Megalosaurus bucklandii. http://dinox.org/hurrell2019g
- Hurrell, S.W. (2019h). Palaeogravity calculations based on weight and mass estimates of Paraceratherium transouralicum. http://dinox.org/hurrell2019h.
- Hutton, J. (1788). Theory of the Earth: or an investigation of the laws observable in the composition, dissolution, and restoration of land upon the globe. Royal Society of Edinburgh.
- Hutton, J. (1795). Theory of the Earth. Volume I.
- Hsü, K. (ed.), (1982). Mountain Building Processes. Academic Press, London, pp.263.
- Ingersoll, R.V. (1988). Tectonics of sedimentary basins. Geol. Soc. Am. Bull. 100, 1704-1719.
- Irving, E. (1977). Drift of major continental blocks since the Devonian. Nature, 270, 304-309.
- Ishikawa, A., Pearson, D.G., Dale, C.W. (2011). Ancient Os isotope signatures from the Ontong Java Plateau lithosphere: tracing lithospheric accretion history, Earth and Planetary Science Letters 301 159-170.
- Jackson, H.R. and Gunnarson K. (1990). Reconstructions of the Arctic: Mesozoic to Present. Tectonophysics 172, 303-322.
- Jacob, K.-H. (1974). Deutung der Genese von Fluoritlagerstätten anhand ihrer Spurenelemente, insbesondere an fraktionierten seltenen Erden (Interpretation of the genesis of fluorine deposits

based on trace elements, with emphasis on fractionated rare earths), TU Berlin, 99 pp.

- Jacob, K.-H. (2010). Über Selbstorganisation und ihre Bedeutung für die Geologie. (About self-organization and its importance in geology). Zeitschrift für Geologische Wissenschaften (ZGW), Berlin, 38, 295-310, 6 plates.
- Jacob, K.-H., Dietrich, S., Krug, H.-J. (1994). Self-organization in mineral fabrics. In: Fractals and Dynamic Systems in Geosciences (Ed.: J.H. Kruhl), Springer, 259-268.
- Jacob, K.-H., Dietrich, S. (2012). Electric Field Forces and Self-Organization. From Common Concepts to New Insights. In: The Earth Expansion Evidence – A Challenge for Geology, Geophysics and Astronomy. Selected Contributions to the Interdisciplinary Workshop of the 37th International School of Geophysics EMFCSC, Erice (4-9 October, 2011) (Eds.: G. Scalera, E. Boschi, S. Cwojdzinski), 407-419.
- Jagoutz, O., Royden, L., Holt, A.F., Becker, T.W. (2015). Anomalously fast convergence of India and Eurasia by double subduction. Nature Geosciences Letters. 8, 475-478.
- Japsen, P. Bidstrup, T. Lidmar-Bergström, K. (2002). Neogene uplift and erosion of southern Scandinavia induced by the rise of the South Swedish Dome. In A.G. Doré, J.A. Cartwright, M.S. Stoker, J.P. Turner & N. White (eds.): Exhumation of the North Atlantic margin: timing, mechanisms and implications for petroleum exploration, 299– 314. Geological Society, London, Special Publication 162.
- Jardetzky, W.S. (1929). La rotation zonale de la planète et les dérives continentales. Acad. Roy. Serbe, Glas. Belgrade, 134, 150-157
- Jardetzky, W. (1954). The principal characteristics of the formation of the Earth's crust. Science, 119 (No. 3090), 361-365
- Jiang, S. He, M. Yue, W. Qi, B. & Liu, J. (2007). Observation of <sup>3</sup>He and <sup>3</sup>H in the volcanic crater lakes: possible evidence for natural nuclear fusion in deep Earth. In 8th International Workshop on Anomalies in Hydrogen/Deuterium Loaded Metals, Sicily, Italy: Citeseer.
- Ji'an S. Mingguo Z. Lüqiao Z. Daming L. (2004). Identification of Five Stages of Dike Swarms in the Shanxi-Hebei-Inner Mongolia Border Area and Its Tectonic Implications. Acta Geologica Sinica – English Edition, 78, 320-330.

Johnson, A. (2019). The Earth... but not as We Know It.

- Johnson, B.D. Powell, C. McA. and Veevers. J.J. (1980). Early spreading history of the Indian Ocean between India and Australia. Earth and Planetary Science Letters . 47, 131-143.
- Johnson, M.R.W. (2002). Shortening budgets and the role of continental subduction during the India-Asia collision. Earth Science Review. 59, 101-123.
- Jones, S. & Ellsworth, J. (2003). Geo-fusion and cold nucleosynthesis in tenth international conference on cold fusion. Cambridge, MA: LENR-CANR. org.
- Jordan, P. (1966). Die Expansion der Erde. Vieweg, Braunschweig, 182p.
- Jordan, P. (1973). The expanding earth. The Physicist's Conception of Nature.
- Kahle, C.F. (1974). Plate Tectonics—Assessments and Reassessments. American Association of Petroleum Geologists. SBN-10: 0891812997. ISBN (electronic): 9781629812182.
- Karna Lidmar-Bergström, Mats Olvmo & Johan M. Bonow (2017). The South Swedish Dome: a key structure for identification of peneplains and conclusions on Phanerozoic tectonics of an ancient shield, GFF, DOI: 10.1080/11035897.2017.1364293.
- Kasting, J. F. & Howard, M. T. (2006). Atmospheric composition and climate on the early earth. Philosophical Transactions of the Royal Society B: Biological Sciences, 361(1474), 1733–1742.
- Ketner, K.B. (2012). An alternative hypothesis for the mid- Paleozoic Antler orogeny in Nevada. USGS, Prof. Paper 1790, 11p.
- Khan, Z.A. and Tewari, R.C. (2016). The concept of Gondwanaland and Pangaea- A appraisal: Journal of Applied Geology and Geophysics, v.4, p.44-56. doi: 10.9790/0990-0403024456.
- Khan, Z.A. and Tewari, R.C. (2017). Problems in accepting Plate Tectonics and subduction as a mechanism of Himalayan evolution. Jour. Applied Geology and Geophysics. 5, 81-100.
- Khan, Z.A. and Tewari, R.C. (2018). Indus-Yarlung Tsangpo Suture zone concept- A second opinion. Jour. Tethys, 5, 218-239.
- Kiessling, W. Flügel, E. Golonka, J. (1999). Paleoreef maps: Evaluation of a comprehensive database on Phanerozoic reefs. AAPG Bulletin, 83/10, 1552-1587.
- King, L.C. (1983). Wandering Continents and Spreading Sea Floors on an Expanding Earth. Wiley, Chichester, pp. 232.

- Keindl, J. (1940) Dehnt sich die Erde aus? Eine geologische Studie. (Is the Earth expanding? A geological study.), Herold-Verlag Dr. Franz Wetzel & Co., Munchen-Sollin, pp.50.
- Klootwijk, C.T. (1986). Greater India's margin: Paleomagnetic evidence for large-scale continental subduction, In: K.G. McKenzie (Ed).Shallow Tethys 2. A. A. Balkema, Rotterdam, 529.
- Kokus, M. (2004). Alternate theory of gravity and geology in seismic prediction. In New Concepts in Global Tectonics; Urbino Workshop 29-31 Aug. Italy.
- Kort, L. (1949). Das Wachen der Earth und die Wanderung der Kontinente. Buchdruckerei, Hannover, pp. 53.
- Koziar, J. (1980). Ekspansja den oceanicznych I jej zwiazek z hipotaza ekspansji Ziemi. Sprawozdania Wroclawskiego Towarzystwa Naukowego, 35, 13-19. [Expansion of the ocean floors and its connection with the hypothesis of the expanding Earth. Reports of the Wroclaw Scientific Society, vol. 35B. Ossolineum, Wroclaw, pp. 13– 19.]
- Koziar, J. (1985). Rozwój oceanów jako przejaw ekspansji Ziemi.
  Geologia nr 8. Uniwersytet Slaski, Katowice, s. 109–114.
  [Development of the oceans as a manifestation of Earth's expansion.
  Geology no. 8. The Silesian University, Katowice, pp. 109–114.]
- Koziar, J. (1991). Prace nad problemami ekspansji Ziemi w oœrodku wroclawskim. Acta Universitatis Wratislaviensis, nr 1375, s. 110–156.
  [Research on the Expanding Earth in the Wrocław scientific community. Acta Universitatis Wratislaviensis, no. 1375, pp. 110–156.]
- Koziar, J. (1991). Nowa rekonstrukcja Gondwany na ekspanduj<sup>1</sup>cej Ziemi, na tle rekonstrukcji dotychczasowych. Acta Universitatis Wratislaviensis, nr 1375, s. 357–396. [A new reconstruction of Gondwana on the expanding Earth. Acta Universitatis Wratislaviensis, no. 1375, pp. 357–396.]
- Koziar, J. (1993). Rozwój Pacyfiku i jego znaczenie dla współczesnej geotektoniki. W: J. Skoczylas (red.), Streszczenia referatów, tom II. Polskie Towarzystwo Geologiczne Oddział w Poznaniu i Instytut Geologii Uniwersytetu im. Adama Mickiewicza w Poznaniu, Poznañ, s. 45–56. [Development of the Pacific and its significance to the contemporary geotectonics. (The expanding Pacific). In: J. Skoczylas (ed). Lecture summaries. vol. II. The Polish Geological Society Poznañ Branch and the Institute of Geology of the Adam Mickiewicz University in Poznañ, Poznañ, pp. 45–56.]

- Koziar, J. (1994). Principles of plate movements on the expanding Earth. In: Frontiers of Fundamental Physics. Eds. M.Barone & F.Selleri. Plenum Press. New York & London: 301 - 307.
- Koziar, J. (2003). Tensional development of active continental margins.
  In: K. H. Jacob (ed.), Materials of the International Conference "Erdexpansion – eine Theorie auf dem Prüfstand" (24–25 May, 2003, Ostbayern Schloss Theuern (Germany). Technische Universität, Berlin, pp. 27–35.
- Koziar, J. (2005). Tensyjny rozwój orogenów sródladowych. Czêsc I, Mechanizm. W: J. Skoczylas (red.), Streszczenia referatów, tom XIV. Polskie Towarzystwo Geologiczne – Oddział w Poznaniu i Instytut Geologii Uniwersytetuim. Adama Mickiewicza w Poznaniu, Poznañ, s. 131–156. [Tensional development of intracontinental fold belts. Part I, Mechanism. In: J. Skoczylas (ed.), Lecture summaries, vol. XIV. The Polish Geological Society – Poznañ Branch and the Institute of Geology of the Adam Mickiewicz University in Poznañ, Poznañ, pp. 131–156.]
- Koziar, J. (2005). Tensyjny rozwój orogenów œródladowych. Czêsc II, Przykłady regionalne. W: J. Skoczylas (red.), Streszczenia referatów, tom XIV. Polskie Towarzystwo Geologiczne – Oddział w Poznaniu i Instytut Geologii Uniwersytetu im. Adama Mickiewicza w Poznaniu, Poznañ, s. 157–196. [Tensional development of intracontinental fold belts. Part II, Global examples. In: J. Skoczylas (ed.), Lecture summaries, vol. XIV. The Polish Geological Society – Poznañ Branch and the Institute of Geology of the Adam Mickiewicz University in Poznañ, Poznañ, pp. 157–196.]
- Koziar, J. (2006). Terrany, czyli geologia w krainie duchów. W: J. Skoczylas (red.), Streszczenia referatów, tom XV. Polskie Towarzystwo Geologiczne – Oddział w Poznaniu i Instytut Geologii Uniwersytetu im. Adama Mickiewicza w Poznaniu, Poznañ, s. 47–98. [Terranes: or geology in a phantoms world. In: J. Skoczylas (ed.), Lecture summaries, vol. XV. The Polish Geological Society – Poznañ Branch and the Institute of Geology of the Adam Mickiewicz University in Poznañ, Poznañ, pp. 47–98.]
- Koziar, J. (2007). Tensional origin of the inversion in the Polish Basin with reference to tensional development of the Bohemian Massif. Extended abstract. In: B. Kontny, V. Schenk (eds.), Abstracts of the 8th Czech Polish Workshop "On Recent Geodynamics of the Sudety Mts. and Adjacent Areas" (Kłodzko, Poland, 29–31 March, 2007). Wrocław University of Environmental and Life Sciences, Wrocław, pp. 17–21.

- Koziar, J. (2011). Shortening of the Length of Day (LOD) Caused by Big Tsunami Earthquakes on the Expanding Earth (extended abstract).
  In: S. Cwojdziňski, G. Scalera (eds.), Pre-Conference Extended Abstracts Book of the 37th Course of the International School of Geophysics. Interdisciplinary Workshop on "The Earth Expansion Evidence: A challenge for Geology, Geophysics and Astronomy." (Ettore Majorana Foundation and Centre for Scientific Culture, Erice, Sicily, 4–9 October, 2011). Istituto Nazionale di Geofisica e Vulcanologia, Rome, pp. 55–58.
- Koziar, J. (2012). Expanding Earth and Space Geodesy. Society of Geologist Alumni of Wroclaw University. Wroclaw 2018.
- Koziar, J. (2018). Falsification of the Eulerian motions of lithospheric plates. Circularity of the plate tectonics theory. LAP LAMBERT Academic Publishing.
- Koziar, J. (2018). Geological proofs of significant expansion of the Earth and its broader scientific context. Association of Geologist Alumni of Wroclaw University, Wroclaw, PL. ISBN 978-83-950414-1-9.
- Koziar, J., Jamrozik, L. (1985). Application of the tension-gravitational model of the tectogenesis to the Carpathian orogen reconstruction.
  In: Proceeding reports of the XIIIth Congress of the Carpatho Balkan Geological Association (Cracow, Poland, 5–10 September, 1985), part I. Polish Geological Institute, Cracow, pp. 200
- Koziar, J., Jamrozik, L. (1994). Tension–gravitational model of island arcs. In: F. Selleri, M. Barone (eds.), Proceedings of the International Conference "Frontiers of Fundamental Physics" (Olympia, Greece, 27–30 September, 1993). Plenum Press, New York and London, pp. 335–337.
- Koziar, J., Muszyński, A. (1980). Spostavki meždu ekstenzjonnoto rozvitije na Srediziemno i Èerno morje. Spisanje na Blgarskoto Geologièesko Družestva, god. XLI, kn. 3, s. 247–259. [Correlations of extensional development of the Mediterranean and the Black Sea. Review of the Bulgarian Geological Society, vol. 41, no. 3, pp. 247– 259.]
- Krause, D.W. and 4 others. (1997). Cosmopolitanism among Gondwanian Late Cretaceous mammals. Nature, 390, 178-208.
- Krouss, L. (2014). A Beacon from the Big Bang. Scientific American 4, 311.59-67.
- Krug, H.-J., Dietrich, S., Jacob, K.-H. (1994). The formation and fragmentation of periodic bands through precipitation and Ostwald ripening. In: Fractals and Dynamic Systems in Geosciences (Ed.: J.H. Kruhl), Springer, 269-289.

- Kuhn, T. (1970). The structure of scientific revolutions. University of Chicago press, 2nd ed edition.
- Kundt, W. (1998). The Gold effect: Odyssey of scientific research. arXiv:astro-ph/9810059v1, 54 S.
- Larson R.L. Pitman W.C. (III), Golovchenko X. Cande S.C. Dewey J.F. Haxby W.F. & LaBrecque (mapcompilers) (1985). The Bedrock Geology of the World. Freeman & Co. New York.
- Lay, T. Hernlund, J. Buffett, A.B. (2008). Core–mantle boundary heat flow. In Nature Geoscience, No. 1, p. 25-32.
- Laya-Pereira, J.C. (2012). Permian carbonates in the Venezuelan Andes. Doctoral Thesis, Durham Univ. 330p.
- Leclerc, G-L. (1751). Theory of the Earth.
- Le Grand, H.E. (1988). Drifting Continents and Shifting Theories. Cambridge University Press.
- Le Pichon, X. (1968). See-floor spreading and continental drift. J.Geophys.Res. 73, 12:3661 3697.
- Le Pichon, X. (2001). My Conversion to Plate Tectonics. In Oreskes, N. (editor), Le Grand, H.E. (2001). Plate tectonics: An insider's history of the modern theory of the Earth. Westview Press.
- Lerner, E. (1992). The Big Bang never happened. Vintage Books, New York.
- Lewis, C. (2000). The Dating Game: One Man's Search for the Age of the Earth, Cambridge University Press, ISBN 0-521-89312-7
- Leyton, M. Monroe, J. (2017). The Source for Up to Half of Earth's Internal Heat Is Unknown. Web: https://www.realclearscience.com/articles/2017/08/05/the\_source\_for\_u p\_to\_half\_of\_earths\_internal\_heat\_is\_unknown.html
- Liang Rixuan, Bai Wanji. (1984). Genesis of ultramafic rocks in Yarlu-Zhangbo ophiolite belt. International Symposium Geology Himalaya, 1, 117-118 (Abstract).
- Lindemann, B. (1927). Kettengebirge, Kontinentale Zerspaltung und Erdexpansion. Gustav Fischer Publishers, Jena. 186p.
- Love, J.J. Thomas, J.N. (2013). Insignificant solar-terrestrial triggering of earthquakes. Geophysical Research Letters. Vol.40, is. 6:1165-1170.
- Lovelock, J.E. (1979). Gaia: A new look at life on Earth. Oxford University Press, Oxford, 176 pp.
- Low, F. S. Kristna, S. (1970). Narrow bond infrared photometry of alfatory. Nature: 3. 23. 13-22.

- Lyell, C. (1830). Principles of Geology: being an attempt to explain the former changes of the Earth's surface, by reference to causes now in operation. Part I.
- Managadze, G.G., Cherepin, V.T., Shkuratovm Y.G., Kolesnik, V.N., Chumikov, A.E. (2011). Simulating OH/H2O formation by solar wind at the lunar surface, Icarus 215, 449–451.
- Mardfar See Amirmardfar.

Makarenko G.F. (1983). Volcanic Seas on Earth and Moon. (In Russian), (Moscow, Izdatel's tvo Nedra.

- Marvin, D. (2018). The Expanding Earth and the Implications on the Geophysics of Earth. 44p.
- Marvin, J.H. (2003). The Nuclear Heart of the Earth. Interview at: http://www.spacedaily.com/news/earth-03k.html.
- Marvin, J.H. (2014). Herdon's Earth and the Dark Side of Science; Perface at: http://nuclearplanet.com/Herdon's\_Earth%20.html.
- Molnar, P. Tapponnier, P. (1975). Cenozoic tectonics of Asia: effects of a continental collision: Science, 189, 419-426.
- Manuel K. Oliver (2009). Earth's Heat Source, the Sun. At: Energy & Environment 20131-144. https://arxiv.org/ftp/arxiv/papers/0905/0905.0704.pdf.
- Mareschal, J-C. et al. (2012). Geoneutrinos and the energy budget of the Earth. Journal of Geodynamics, Vol. 54, p. 43– 54.
- Maxlow, J. (1995). Global Expansion Tectonics: The geological implications of an expanding Earth. Unpublished Master of Science thesis, Curtin University of Technology, Perth, Western Australia.
- Maxlow, J. (2001). Quantification of an Archaean to Recent Earth Expansion Process Using Global Geological and Geophysical Data Sets. PhD thesis, Curtin University of Technology, Western Australia.
- Maxlow, J. (2002). Quantification of an Archaean to recent Earth Expansion Process using Global Geological and Geophysical Data Sets. Unpublished PhD thesis, Curtin University of Technology, Perth, Western Australia.
- Maxlow, J. (2003). Quantification of an Archaean to Recent Earth expansion process. In Scalera, G and Jacob, K-H. (Editors) 2003. Why Expanding Earth? A book in honour of Ott. Christoph Hilgenberg. INGV publisher Roma. 335-349.
- Maxlow, J. (2005). Terra non firma Earth: Plate Tectonics is a myth. Terrella Press.

- Maxlow, J. (2014). On the Origin of Continents and Oceans: A Paradigm Shift in Understanding. Perth, Western Australia: Terrella Press.
- Maxlow, J. (2015). Expansion Tectonics: A Complimentary Download. Terrella Press, 114p.
- Maxlow, J. (2018). Beyond Plate Tectonics: Unsettling settled science. Aracne Editrice, Roma. www.aracneeditrice.it
- McCarthy, D. (2003). The trans-pacific zipper effect: disjunct sister taxa and matching geological outlines that link the pacific margins. Journal of Biogeography, 30(10), 1545–1561. https://doi.org/10.1046/j.1365-2699.2003.00929.x
- McCarthy, D. (2011). Here be dragons: how the study of animal and plant distributions revolutionized our views of life and Earth. OUP Oxford.
- McElhinny M.W. Lock J. (1996). IAGA paleomagnetic databases with Access. Surveys in Geophysics, 17, 575-591.
- McKenzie, D.P. (1977). Plate Tectonics and Its Relationship to the Evolution of Ideas in the Geological Sciences, Daedalus Vol. 106 No. 3, 97-124.
- Menard, H.W. (1986). The Ocean of Truth: A Personal History of Global Tectonics. Princeton University Press.
- Meservey, R. (1969). Topological inconsistency of continental drift in the present-sized earth. Science.
- Meyerhoff, A.A., Tanner, I., Morris A.E.L., Martin, B.D., Agocs, W.B., Meyerhoff, H.A. (1992). Surge tectonics: a new hypothesis of Earth dynamics. In: Chatterjee, S. and Hotton, N. (eds.): New Concepts in Global Tectonics. Texas Tech. University Press, Lubbock, 309-409.
- Meyerhoff, A.A. (1995). Surge-tectonic evolution of southeastern Asia: A geohydro-dynamics approach. Jour. Southeast Asian Earth Sciences, 12, 143-247.
- Meyerhoff, A.A., Boucot, A.J., Meyerhoff, H.D., Dickins, J.M. (1996). Phanerozoic faunal and floral realms of the Earth: The intercalary relations of the Malvinokaffric and Gondwana faunal realm with the Tethyan faunal realm. Mem Geological Society of America No. 189.
- Miller, E.L. Kuznetsov, N. Soboleva, A. Udoratina, O. Grove, M.J. Gehrels, G. (2011). Baltica in the Cordillera? Geology, 39/8, 791-794. Doi: 10.1130/G31910.1.
- Mizuno, T. (1998). Nuclear transmutation: the reality of cold fusion. Infinite Energy Press Concord.

- Molnar, P. (2007). An examination of evidence used to infer late Cenozoic "Uplift" of mountain belts and other high terrain: What scientific question does such evidence pose? Journal of the Geological Society of India. 70, 395-410.
- Moores, E.M. (1991). Southwest U.S.—East Antarctic (SWEAT) connection: A hypothesis. Geology 19, 425-428.
- Moores, E.M. Kellogg, L.H. and Dilek, Y. (2000). Tethyan Ophiolites, mantle convection and tectonic historical contingency: A resolution of the ophiolite conundrum. GSA. Inc. Special Paper #349 in Ophiolites and Oceanic Crust: New Insight from the Field Studies and the Drilling Program, 349, 3-12.
- Myers, L.S. (2004). Earth expanding rapidly by external accretion expansion. In Urbino Workshop 29-31 August.
- Myers, L.S. (2008). A growing and expanding Earth is no longer questionable. (Washington, D.C.: American Geophysical Union, Spring Meeting, 26a. Myers).
- Myers, L.S. (2015). Gravity: The Source of Earth's Water. Page Publishing Inc. ISBN-13: 978-1682137116.
- Najman, Y. and 9 others. (2010). Timing of India-Asia collision: geological, biostratigraphic and paleomagnetic constraints. Jour. Geophy. Research, 115, 1978-2012.
- Neuendorf, K.K.E., Mehl Jr, J.P., Jackson, J.A. (Editors) (2011). Glossary of Geology (Fifth Edition), Revised, American Geosciences Institute, Alexandria, Virginia.
- Neiman, V.B., 1962: Razsirjajuscajasja Zemlja (The expanding Earth). Gosudarstvennoje Izdatelstwo Geograficeskoj Literatury, Moskwa.
- Nicolas, A. Bouchez, J.L. Blaise, J. Poirier, J.P. (1977). Geological aspects of deformation in continental shear zones. Tectonophys. 42, 55-73.
- Nicolas, A. Poirier, J. P. (1976): Crystalline Plasticity and Solid State Flow in Metamorphic Rocks. J. Wiley & Sons, London, 444p.
- Nicolis, G., Prigogine, I. (1987). Die Erforschung des Komplexen. Piper, München, Zürich, 384 pp.
- Noel, D. (1986). Nut tree distributions and the expansion of the Earth. http:// wayback.archiveit.org/1941/20100524190351/http://www.wanatca.org.au/Q-Yearbook/Y11all.pdf
- Noel, D. (1989). Nuteeriat: nut trees, the expanding Earth, Rottnest Island, and all that–. Published for the Planetary Development Group, Tree Crops Centre by Cornucopia Press. Reprint available from

Amazon, https://www.amazon.com/Nuteeriat-Expanding-Rottnest-Island-P-Book/dp/1982976624/

- Noel, D. (2012). Inside The Earth -- The Heartfire Model. http://www.aoi.com.au/bcw/Heartfire/index.htm
- Noel, D. (2013). Inside the Earth -- The Heartfire Model. http://www.aoi.com.au/bcw/Heartfire/index.htm
- Noel, D. (2017a). EP302: The Earth-Expansion Model Part A --The Death of Plate Tectonics. http://www.aoi.com.au/EP/EP302.htm. [A revision of "Fixed-Earth and Expanding-Earth Theories -- Time for a Paradigm Shift?"

<http://www.aoi.com.au/bcw/FixedorExpandingEarth.htm> 2004.]

Noel, D. (2017b). EP303: The Earth-Expansion Model Part B -- Answers to A Hundred Puzzles. http://www.aoi.com.au/EP/EP303.htm [A revision of "Fixed-Earth and Expanding-Earth Theories -- Time for a Paradigm Shift?"

<http://www.aoi.com.au/bcw/FixedorExpandingEarth.htm> 2004.]

- Noel, D. (2017c). XT807: The Concore Model of planet and star interiors. http://www.aoi.com.au/Extracts/XT807.htm [An extract from Inside "The Earth -- The Heartfire Model". ref. 9, 2012]
- Norin, E. (1946). Geological expedition in Western Tibet: Report Sino-Swedish Expedition, Stockholm, 1-229.
- Nutman, A.P. Clark R.L. Friend C.R.L. Bennett V.C. McGregor V.C. (2004). Dating of the Ameralik dyke swarms of the Nuuk district, southern West Greenland: mafic intrusion events starting from c. 3510 Ma. Journal of the Geological Society, 161, 421-430; DOI: 10.1144/0016-764903-043.
- Ogrisseg, J. (2009). Dogmas may blinker mainstream scientific thinking. https://www.japantimes.co.jp/life/2009/11/22/life/dogmas-may-blinkermainstream-scientific-thinking/
- Ollier, C.D. (1969). 'Weathering', Oliver & Boyd, Edinburgh, 304.
- Ollier, C.D. (1981). Tectonics and Landforms, Longman, Harlow, 324.
- Ollier, C.D. (2002). The structure and origin of mountains: Preplanation and post-planation gravity structures. in Dramis F. Farabollini P. Molin P. (Eds.) Large-scale vertical movements and related gravitational processes. In: Proc. International Workshop, Camerino-Roma 21-26 June 1999, Studi Geologici Camerti, Numero Speciale; pp.147- \155, Edimond,
- Ollier, C.D. (2003). The origin of mountains on an expanding Earth, and other hypotheses. In Scalera,G. & Jaob, H. (eds) Why Expanding Earth. 129 160. INGV Publisher, Rome.

- Ollier, C.D. (2004). The evolution of mountains on passive continental margins. 59 88 In: Slaymaker, O. and Owens, P. (eds.): Mountain Geomorphology. Edward Arnold, London, Città di Castello (Italy).
- Ollier, C.D. (2006). A plate tectonics failure: the geological cycle and conservation of continents and oceans. Annals of Geophysics, Supplement to Vol. 49, N. 1, Chapter 8, 427-436.
- Ollier, C.D. (2007). Exceptional planets and moons, and theories of the expanding Earth. New Concepts in Global Tectonics, 45, 52-54.
- Ollier, C.D. (2012a). Dykes, crustal extension and global tectonics. In Scalera, G. Boschi, E. and Cwojdzinski (eds.) The Earth Expansion Evidence – a challenge for Geology, Geophysics and Astronomy. Selected Contributions to the Interdisciplinary Workshop of the 37th International School of Geophysics EMFCSC, Erice (4-9 October 2011), 207 – 304.
- Ollier, C.D. (2012b). Extension everywhere: rifts, continental margins and island arcs. In Scalera, G. Boschi, E. and Cwojdzinski (eds.) In The Earth Expansion Evidence–a challenge for Geology, Geophysics and Astronomy. Selected Contributions to the Interdisciplinary Workshop of the 37th International School of Geophysics EMFCSC, Erice (4-9 October 2011), 61 – 76.
- Ollier, C.D., Koziar, J. (2007). Dlaczego cykle geologiczne tektoniki p<sup>3</sup>yt nie sprawdzaj<sup>1</sup> siê? Przegl<sup>1</sup>d Geologiczny, tom 55, nr 5, s. 375–382. [Why the plate tectonics rock cycles do not work? Geological Review, vol. 55, no. 5, pp. 375–382.]
- Ollier, C.D. Pain, C.F. (2000). The Origin of Mountains, Routledge, London.
- Ollier, C.D. Pain C.F. (2019). Neotectonic mountain uplift and geomorphology. Geomorfologiya. 2019;(4):3-26. https://doi.org/10.31857/S0435-4281201943-26.
- Öpik, E. (1971). Cratering and the moon's surface. In Advances in Astronomy and Astrophysics. Elsevier, vol. 8, pp. 107–337.
- Oreskes, N. (1989). The Rejection of Continental Drift: Theory and Method in American Earth Science.
- Oreskes, N. (editor), Le Grand, H.E. (2002). Plate tectonics: An insider's history of the modern theory of the Earth. Westview Press.
- Orlando, T.M., Jones, B.M., Aleksandrov, A.B., Hibbits, C.A., Dyar, M.D. (2018). A Solar Wind Source of Water in the Polar Regions of the Moon? Lunar Polar Volatiles 2018 (LPI Contrib. No. 2087).
- Orlenok, V. (2010). Global volcanism and oceanization of the Earth and planets. Kaliningrad: I.Kant State University of Russia Press, 167.

- Ortoleva, P. (1984). Geochemical Self-Organization. Oxford Monogr.Geol. Geophys., 23, 411 pp.
- Owen, H.G. (1976). Continental displacement and expansion of the Earth during the Mesozoic and Cenozoic. Philosophical Transactions of the Royal Society of London. A 281, 223-291.
- Owen, H.G. (1983). Atlas of continental displacement 200 million years to the Present. Cambridge Earth Sciences Series. Cambridge University Press. i-x, 1-159, 76 maps.
- Owen, H.G. (1984). The Earth Is Expanding and We Don't Know Why. In New Scientist, No. 22, Nov. 22, 1984. 27-
- Owen, H.G. (1996). Boreal and Tethyan late Aptian to late Albian ammonite zonation and Palaeobiogeography. Mitteilungen aus dem Geologisch-Paläontologischen Institut der Universität Hamburg. 77, 461-481.
- Owen, H.G. (2012). Earth expansion Some Mistakes, What Happened in the Palaeozoic and the Way Ahead. In Scalera G. Boschi, E. and Cwojdzinski, S Editors. The Earth Expansion Evidence – A challenge for Geology, Geophysics and Astronomy Erice, Sicily, 4-9 October 2012, 77-89.
- Owen, L.A. (2004). Cenozoic evolution of global mountain systems. 132
   152 In: Slaymaker, O. and Owens, P. (eds.): Mountain Geomorphology. Edward Arnold, London.
- Patriat, F., Achache, J. (1984). The Indian-Eurasian collision. A synthesis of oceanic magnetic anomalies and the comparison with continental paleomagnetic studies. International Symposium Geology Himalayas, 2, 14 (abstract).
- Peale, J.S. (1999). Origin and Evolution of the Natural Satelits. Annu. Rev. Astron. Astrophys. 37:533–602.
- Peishing, Bao and Wang Xibin. (1984). The two suites of volcanic in the Yarlung-Zhangbo River ophiolite belt - a discussion on the emplacement mechanism of ophiolites. International Symposium Geology Himalaya 1, 103-105 (Abstract).
- Pfeufer, J. (1981). Die Gebirgsbildungsprozesse als Folge der Expansion der Erde. Glückauf, Essen, 125 pp.
- Pisarevsky, S. (2005). Global Paleomagnetic Database (GPMDB V 4.6). Tectonics Special Research Centre of the University of Western Australia Web site (http://www.tsrc.uwa.edu.au/).
- Pitcher, W.S. Atherton, M.P. Cobbing, E.J. Beckinsale, R.D. (1985). Magmatism at a Plate Edge. Blackie, Halstead Press, Glasgow, 328p.
- Playfair, J. (1802). Illustrations of the Huttonian Theory of the Earth.

- Poirier, J.P. (1976). Crystalline Plasticity and Solid State Flow in Metamorphic Rocks. J. Wiley & Sons, London, 444p.
- Popper, K. (1963). Science as falsification. In The Growth of Scientific Knowledge (pp. 33–39). London: Routledge.
- Prasad, G. R. Verma, O. Flynn, J.J. and Goswami, A. (2013). A late Cretaceous vertebrate fauna from the Cauvery basin, South India: Implications for Gondwanian paleogeography. Jour. Vertebrate Paleontology, 33, 1260-1268.
- Pratt, D. (2000). Plate Tectonics: A paradigm under threat. Jour. Scientific Exploration. 14, 307-352.
- Priestley, J. (1767). The History and Present State of Electricity. London.
- Puchkov, V.N. (2009). The evolution of the Uralian orogen. (London: Geological Society, Special publication, V. 327, 2009), 161-195. DOI: 10.1144/SP327.9.
- Rage, J.C. (2003). Relationships of the Malagasy fauna during the Late Cretaceous: Northern of southern routes? ActaPaleontologicaPolonica, 48, 661-662.
- Rage, J.C. (2016). Gondwana, Tethys and terrestrial vertebrates during Mesozoic and Cenozoic. In: Gondwana and Tethys. M.G. Audrey-Charles and A. Hallam (Eds.).Geological Society of America Special publication 37, 255-273.
- Raiverman, V. (1992). Trans-Asiatic lineaments and Himalayan orogeny, In: A. K. Sinha (Ed). Himalayan Orogen and global tectonics: Oxford & IBH. Publication, New Delhi, 121-156.
- Raiverman, V. (2002). Foreland sedimentation in Himalayan tectonic regime: A relook at the Orogenic process: B.S. M. P.S. Publ, New Delhi, 1- 378.
- Rattclife, H. (2017). A review of Anomalous Redshif Data. In: The Galileo of Polmar. Essay in memory of Alton Arp edited by Christofer C. Fulton and Martin Cocus.
- Reading, H.G. (1980). Characteristics and recognition of strike-slip fault systems. In: Sedimentation in Oblique-Slip Mobile Zones (Eds. P.F. Balance, H.G. Reading), Internat. Assoc. Sedimentol. Spec. Publ. 4, 7-26.
- Reich, W. (1945/1982). The Bioelectrical Investigation of Sexuality and Anxiety. Farrar, Straus and Giroux, New York, xi + 161 pp.
- Reich, W. (1949/1951/1973). Ether, God and Devil/Cosmic Superimposition. Farrar, Straus and Giroux, New York, 308 pp.

- Reston, T. (2007). Extension discrepancy at North Atlantic nonvolcanic rifted margins: Depth-dependent stretching or unrecognized faulting? Geology 35, 367-370.
- Rickard, M.J. (1969) Relief of curvature on expansion a possible mechanism of geosynclinal formation and orogenesis. Tectonophysics 8(2): 129 144.
- Reitan, P.H. (1968a). Frictional heat during metamorphism: quantitative evaluation of concentration of heat generation in time. Lithos, 1, 151-163.
- Reitan, P.H. (1968b). Frictional heat during metamorphism: quantitative evaluation of concentration of heat generation in space. Lithos, 1, 268-274.
- Reitan, P.H. (1988). Global dynamics and the temperatures of metamorphism. Bull. Geol. Inst. Univ. Uppsala, N.S. 14, 21-24.
- Rogers, (1985). Quote given in Carey (1988).
- Romanowicz, B., Gung, Y. (2002). Superplumes from the Core-Mantle Boundary to the Lithosphere: Implications for Heat Flux." Science 96.5567. (Stanford, CA: Highwire Press, 2002).513-516. DOI: 10.1126/science.1069404.
- Romans, B. (2008). Subduction Denialism, Part 1: The Backstory. https://clasticdetritus.com/2008/11/14/subduction-denialism-part-1-thebackstory/
- Roques, M. (1941). Les schistes cristallins de la partie sud-ouest du Massif Central Français. Mém. Serv. Carte géol. France, 512p.
- Rubin, V.C. (1988). Dark matter in the universe. Proceedings of the American Philosophical Society, vol. 132, no. 3, pp. 258–267.
- Runcorn, S.K. (Ed.). (1962). Continental drift. Elsevier.
- Runcorn, S.K. (Ed.). (1969). The Application of the Modern Physics to The Earth and Planetary Interiors. (N.A.T.O. Advanced Study Institute)
- Rust, J. and 15 Others. (2010). Biogeographic and evolutionary implications of a diverse paleobiota in amber from the early Eocene of India. Proc. National Academy Science, 107, 18360-18365.
- Sarwar, G. and Khalil, Y.S. (2017). The saga of India's drift and suprasubduction origin of the ophiolites on its northwestern margin, Pakistan.New Concepts in Global Tectonics Journal. 5, 27-47.
- Scalera, G. (2003). Samuel Warren Carey. Commemorative memoir. In Scalera, G. and Jacob, K-H., (Editors) 2003. Why Expanding Earth? A book in honour of Ott Christoph Hilgenberg. Proceedings of the 3rd Lautenthaler Montanistisches Colloquium, Mining Industry Museum,

Lautenthal (Germany) May 26, 2001 (INGV Publication, Rome), 85-95.

- Scalera G. (2003). The expanding Earth: a sound idea for the new millennium. In: G. Scalera and K.-H. Jacob (eds.): Why Expanding Earth? – A book in Honour of Ott Christoph Hilgenberg. Proceedings of the 3rd Lautenthaler Montanistisches Colloquium, Mining Industry Museum, Lautenthal (Germany) May 26, 2001 (INGV Publication, Rome), 181-232.
- Scalera, G. (2003). Bibliographical sources for the expanding Earth. In: G. Scalera and K.-H. Jacob (eds.): Why Expanding Earth? – A book in Honour of Ott Christoph Hilgenberg. Proceedings of the 3rd Lautenthaler Montanistisches Colloquium, Mining Industry Museum, Lautenthal (Germany) May 26, 2001 (INGV Publication, Rome).
- Scalera, G. (2006). The Mediterranean as a slowly nascent ocean. Annals of Geophysics, Supplement to V. 49, No. 1, 451-482.
- Scalera, G. (2008). Great and old earthquakes against great and old paradigms – paradoxes, historical roots, alternative answers. Advances in Geosciences, 14, 41–57.
- Scalera, G. (2009). Mantovani and his ideas on the expanding Earth, as revealed by his correspondence and manuscripts. Annals of Geophysics, 52(6), 615-648.
- Scalera, G. (2011). South American volcanoes and great earthquakes. Article Cwojdziński. Rome, (2012), 492.
- Scalera, G. (2011). The Earth Expansion Evidence, A challenge for geology, geophysics and astronomy. Contribution to the Interdisciplinary Workshop, held in Erice, Sicily, Italy (4-9 October 2011). Post-conference publication edited by Giancarlo Scalera (editor in chief), EnzoBoschi, and Stefan Cwojdziński. Rome (2012), 492.
- Scalera, G. (2013). The vague volcano-seismic clock of the South American Pacific margin. Advances in Geosciences, 35, 89–103.
- Scalera G., Braun, T. (2003). Ott. Christoph Hilgenberg in twentieth century Geophysics. In Scalera, G and Jacob, K-H., (Editors) 2003.Why Expanding Earth? A book in honour of Ott Christoph Hilgenberg. INGV publisher Roma. 25-41.
- Scalera, G., Jacob, K-H., (Editors) (2003). Why Expanding Earth? A book in honour of Ott Christoph Hilgenberg. INGV publisher Rome. 465 pp with extensive bibliography.
- Scalera, G. (editor in chief): Hilgenberg, O. C. (2003/1933/1939)Formation and development of the: contraction or expansion. InGiancarlo Scalera, and Karl-Heinz Jacob (eds): Why Expanding Earth?

Proceedings of the Lautenthal Colloquium, held on May 26, 2001 Honour off OttChistoph Hilgenberg. INGV, Rome 2003.

- Scalera, G., Boschi, E. and Cwojdzinski (Editors) (2012). The Earth Expansion Evidence – A challenge for Geology, Geophysics and Astronomy. Selected Contributions to the Interdisciplinary Workshop of the 37th International School of Geophysics EMFCSC, Erice (4-9 October 2011), Aracne Editrice, Rome, 494pp.
- Schaer, J.P. and Rogers, J. (1987). The Anatomy of Mountain Ranges. Princeton University Press, Princeton, N.J. pp.298.
- Sharaf, M. (1983). Fury on Earth, A Biography of Wilhelm Reich. St. Martin's Press, New York, xiii + 550 pp.
- Schirber, M. (2005). Core of a Supernova Goes Missing. At: http://www.space.com/1168-core-supernova-missing.html.
- Scholz, C.H. (1980). Shear heating and the state of stress on faults. J.Geophys. Res. 85 (No. B11), 6174-6184
- Scholz, C.H. Beavan, J. Hanks, T.C. (1979). Frictional metamorphism, argon depletion, and tectonic stress on the Alpine Fault, New Zealand. J. Geophys. Res. 84 (No. B12), 6770-6782
- Schwinner, R.G. (1924). Scherung, der Zentralbegriff der Tektonik. Cbl. Miner. Geol. Paläont. 469-479
- Sciama, W. D. (2012/1959) The unity of the Universe. Courier Corporation ISBN 0486135896 p. 256.
- Scoppola, B. Boccaletti, D. Bevis, M. Carminati, E. Doglioni, C. (2006). The westward drift of the lithosphere: A rotational drag? Geol. Soc. Am. Bull. 118/1-2, 199-209. Doi: 10.1130/B25734.1.
- Scotese, C.R. (1994). Paleogeographic maps. In: Klein, G. D. ed. Pangea: paleoclimate, tectonics, and sedimentation during accretion, zenith, and breakup of a supercontinent. Geological Society of America Special Paper, 288.
- Scotese, C.R. (2014). Atlas of Permo-Carboniferous Paleogeographic Maps (Mollweide Projection), Maps 53-64, Vol. 4, The Late Paleozoic, PALEOMAP Atlas for ArcGIS, PALEOMAP Project, Evanston, IL.
- Seclaman, M. (1982). Semnificatia genetica a liniatiilor minerale in sisturile cristaline din Carpatii Meridionali. St. Cerc. Geol. Geofiz. Geogr.Ser. Geol. 27,8-17.
- Seebeck, T.J. (1826). Über die magnetische Polarisation der Metalle und Erze durch Temperaturdifferenz. Ann. Phys., 82/3, 253-286.
- Shannon, M. C. & Agee, C. B. (1998). Percolation of core melts at lower mantle conditions. Science 280, 1059 1061.

- Shehu, V. (1971). The age and origin of the porphyry granite of Fierza. (In Albanian).Bul.Of Sc. Tirana Unv.No 1 p 127 141.
- Shehu, V. (1988). Developing Earth. (In Albanian). Tirana, Albania. Sht. Bot. 8 Nëntori, 180.
- Shehu, V. (2004). The Earth, a sample of universe in our hands, according to the Earth expansion through growing and developing processes. New Concepts in Global Tectonics. Urbino Italy: Workshop, Aug. 29- 31.
- Shehu, V. (2005). The Growing and Developing Earth. No. Charleston, S.C.: BookSuege, LLC (2005), ISBN 1-4196-1963-3, USA, 218.
- Shehu, V. (2009). The Growing and Developing Earth. (In Albanian). Tiranë, Albania: Sht. Bot. Dudaj. 361.
- Shehu, V. (2012/2011). Earth Expansion through Activity of the Earth Core-Kernel as an active cosmic Object. In: The Earth Expansion Evidence, A challenge for geology, geophysics and astronomy. Selected Contributions to the Interdisciplinary Workshop, (held in Erice, Sicily, Italy 4-9 October. 2011). 243-262. Post-conference publication edited by GiacarloScalera (editor in chief), EnzoBoschi, and Stefan Cwojdziñski. 263-273. Rome.
- Shehu, V. (2016). The Earth's Core, an Energetic Cosmic Object. Printed by Create Space, An Amazom.com Company. USA 2016. 80p. https://www.amazon.ca/Earths-Core-Energetic-Cosmic-Object/dp/1512290874.
- Shen, W.B, et al. (2008). The expanding Earth: evidences from temporary gravity fields and space geodesic GEPH. Research Abstracts V. 10 EGU2008-A-0473.
- Shields, O. (1979). Evidence for initial opening of the Pacific Ocean in the Jurassic. Paleogeography, Paleoclimatology, Paleoecology 26, 181-220.
- Shields, O. (1997). Is plate tectonics withstanding the test of time? Annali di Geofisica, Vol XL, 1-8.
- Smiley, C.J. (1992). Plaeofloras, faunas, and continental drift: Some problem areas. In: S. Chatterjee and N. Hotton (Eds). New Concepts in Global Tectonics. Texas Tech. University Press, 241-257.
- Smith, A.G. (2006). Tethyan Ophiolite emplacement, Africa to Europe motion, and Atlantic spreading. In: The Tectonic Development of the Eastern Mediterranean Region. A.H.F. Robertson and D. Mountrakis, (Eds.). (London Geographical Society, Special Publication 260, 1-9.
- Smith, A.G. and Hallam, A. (1970). The fit of the southern continents: Nature, 225, 139-144.

- Smith, A.G. Briden, J.C. and Drewry, G.E. (1973). Phanerozoic World Maps. In Hughes, N.F. Organisms and Continents through time. Special Papers in Palaeontology. 12, 1-43.
- Smith, A.G. Hurley, A.M and Briden, J.C. (1980). Phanerozoic Palaeocontinental World Maps. Cambridge University Press Earth Science Series. 107 pp.
- Smith A. G. Smith D. G. & Funnell B. M. (1994). Atlas of Mesozoic and Cenozoic coastlines. Cambridge University Press.
- Soja, C.M. Antoshkina, A.I. (1997). Coeval development of Silurian stromatolite reefs in Alaska and the Ural Mountains: Implications for paleogeography of the Alexander terrane. Geology, 25/6, 539-542.
- Spencer, E.W. (1977). Introduction to the Structure of the Erath. McGraw-Hill, Paperback, 640p.
- Steiner, J., (1967). The sequence of geological events and the dynamics of the Milky Way galaxy. Jour. Geol. Soc. Australia, 14, 99-132.
- Steiner, L. (2014). Von der alpinen Schub- zur Gleitdecke. (From Alpine thrust nappe to downsliding thrust sheet). Z. geol. Wiss., 41-42, 185-196.
- Steinhorsson S., Thoraninsson S. (1997). Iceland. In: Moores E.M. and Fairbridge R.W. (eds.) Encyclopedia of European and Asian Geology. Chapman & Hall, London, 341-352.
- Stern and Gerya (2018) Subduction initiation in nature and models: A review, Tectonophysics 746, 173-198.
- Stevens, G. (1988). John Bradley: a New Zealand pioneer in continental drift studies. Geol. Soc. New Zealand Newsletter, No 17: 30–38. Quoted in Frankel (2012) Volume II.
- Strick, J.E. (2015). Wilhelm Reich, Biologist. Harvard University Press, Cambridge, MA, 487 pp.
- Stille, H. (1936). The present tectonic state of the Earth. Bull. Am. Assoc. Petrol. Geol. 20, 849-80.
- Storetvedt, K.M. (1997). Our evolving planet: Earth history in a new perspective. Alma Mater, Bergen, pp. 456.
- Storetvedt, K.M. (2010). Falling plate tectonics-rising new paradigm: salient historical facts and current tuation. NCGT Newletter, 55, 4-34.
- Strong, D.F. Hanmer, S.K. (1981). The leucogranites of southern Brittany: origin by faulting, frictional heating, fluid flux and fractional melting. Can. Mineralogist, 19, 163-176.
- Strutinski, C. (1987). Strike-slip faults what are they really standing for? General features with exemplifications from the Romanian

Carpathians. Studia Univ. Babes-Bolyai, Geologia-Geographia, XXXII/2, 47-59.

- Strutinski, C. (1990). The importance of transcurrence phenomena in mountain building. In: Critical Aspects of the Plate Tectonics Theory, Volume II (Eds. V. Belousov et al.), Theophrastus Publ. S.A. Athens, 141-166.
- Strutinski, C. (1994). An orogenic model consistent with Earth expansion. In: Frontiers of Fundamental Physics (Eds. M. Barone, F. Selleri), Plenum Press, New York, 287-294.
- Strutinski, C. (1997). Causal Relations between Crustal Transcurrent Systems and Regional Metamorphism, with Reference to the Upper Proterozoic - ?Cambrian Formations of Central Dobrogea. Doctoral Thesis (Unpublished, in Romanian), Universitatea Bucuresti, 288p
- Strutinski, C. (2012). Contradictory aspects in the evolution of life hinting at gravitational acceleration through time. In: The Earth Expansion Evidence. A Challenge for Geology, Geophysics and Astronomy. (Eds.: G. Scalera, E. Boschi, S. Cwojdzinski). Selected contributions to the Interdisciplinary Workshop of the 37th International School of Geophysics EMFCSC, Erice (4-9 October 2011), Aracne Editrice, Rome, 343-364.
- Strutinski, C. (2013). Wachsende Schwerkraft Triebfeder der Evolution? http://www.wachsende-erde.de/webcontent/bilder/strut/Strutinski-Wachsende%20Schwerkraft.pdf
- Strutinski, C. (2015). Zwei Jahrhunderte Geologie. Von Abraham Gottlieb Werner zu Samuel Warren Carey. http://www.wachsendeerde.de/web-content/2\_material6strutinski1.html
- Strutinski, C. (2016). Massenextinktionen aus Sicht der Hypothese eines wachsenden Erdballs. http://www.wachsende-erde.de/web-content/bilder/strut/massenextinktionen5.pdf
- Strutinski, C. (2017). An alternative view on subduction zones. Powerpoint presentation at the 2nd International Physics Conference, Brussels, 28-30 August 2017. J. Phys. Chem. Biophys. 7/3 (Abstract), 64. Doi: 10.4172/2161-0398-C1-023.
- Strutinski, C. (2018a). Fragmentation of the northeastern paleo-Indian oceanic domain by a creeping lithospheric current : Evidence from the Ontong Java Plateau. J. Phys. Chem. Biophys. 8 (Abstract), 74. Doi: 10.4172/2161-0398-C2-031.
- Strutinski, C. (2018b). Plattentektonik passé. Wie Mantelströme und Erdwachstum den indopazifischen Raum gestalten. Eigenverlag, Saarbrücken, 127p.

- Strutinski, C. (2019). Orogene auf einer wachsenden Erde ("Vergiss dein Schulwissen die Erde ist anders"). Powerpoint to the Presentation held in the Heiner Studt Studio, Hamburg, 18.10.2019.
- Strutinski, C. Paica, M. Bucur, I. (1983). The Supragetic Nappe in the Poiana Rusca Massif – an argumentation. An. Inst. Geol. Geofiz, LX, 221-229.
- Strutinski, C. Puste, A. (2001). Along-strike shearing instead of orthogonal compression: A different viewpoint on orogeny and regional metamorphism. Himalayan Geol. 22/1, 191-198.
- Strutinski, C. Stan, R. Puste, A. (2003). Geotectonic hypotheses at the beginning of the 21st century. In: Why Expanding Earth? A Book in Honour of Ott Christoph Hilgenberg (Eds. G. Scalera, K.H. Jacob), INGV, Rome, 259-273.
- Stuart, F.M. Lass-Evans, S. Fitton, J.G. and Ellam, R.M. (2003). High 3He/4He ratios in picritic basalts from Baffin Island and the role of a mixed reservoir in mantle plumes. Nature, 424, 57-59.
- Sudiro, P. (2014). The Earth Expansion Theory and its transition from scientific hypothesis to pseudoscientific belief. History of Geo-and Space Sciences, No 135-148. Web: https://www.hist-geo-space-sci.net/5/135/2014/hgss-5-135-2014.pdf.
- Suess, E. (1889). Dass Antilitz der Erde, 2, Pt. 3, Die mere der Erdee, Vienna. 704p.
- Sullivan, W. (1974). Continents in motion; the new Earth debate. New York, NY: McGraw-Hill.
- Sylvester, A.G. (1988). Strike-slip faults. Geol. Soc. Am. Bull. 100, 1666-1703
- Szpak, S. Mosier-Boss, P. Gordon, F. Dea, J. Miles, M. Khim, J. Forsley, L. (2008). LENR research using co-deposition. In Proc. the 14th Int. Conf. on Condensed Matter Nuclear Science, Washington, DC (pp. 766–771).
- Tarling, D.H. Runcorn, S.K. (1973). Implications of Continental Drift to the Earth Sciences. (NATO Advanced Study Institutes) Symposium, University of Newcastle, England April 1974. Academic Press. Volume 2, 1184 pp.
- Tchalenko, J.S. (1970). Similarities between shear zones of different magnitudes. Geol. Soc. Am. Bull. 81, 1626-1640.
- Tchudinov, J.W. (1998) Global Eduction Tectonics of the Expanding Earth. VSP. Utrecht, the Netherlands.
- Tebbe, J. (1980). Print and American culture. American Quarterly, 32(3), 259–279.

- Tharp, M., Frankel, H. (1986). Mappers of the deep. Natural history. New York NY, 95(010), 48-48.
- Thompson, D.W. (1917/1966). On Growth and Form. Cambridge University Press, xiv + 346 pp.
- Thomson, W. (1854). Thermo-electric currents. Trans. Roy. Soc. Edinburgh, 21, 123-171.
- Turcotte, D.L., Oxburgh, E.R. (1973). Mid-plate Tectonics, Nature 244, 337-339.
- Tuttle, R.J. (2012). The Fourth Source: Effects of Natural Nuclear Reactors. Universal Publishers, 580p.
- Van Andel, T.H. 1984. Plate Tectonics at the threshold of middle age. Geologie en Mijnboaw, 63, 337-341.
- Vanderhaeghe, O., Teyssier, C. (1997). Formation of the Shuswap metamorphic core complex during late orogenic collapse of the Canadian Cordillera: Role of ductile thinning and partial melting of the mid- to lower crust. Geodinam. Acta, 10/2, 41-58. Doi: 10.1080/09853111.1997.11105292
- Vanderhaeghe, O., Burg, J.P., Teyssier, C. (1999). Exhumation of migmatites in two collapsed orogens: Canadian Cordillera and French Variscides. In: Exhumation Processes: Normal Faulting, Ductile Flow and Erosion (Eds. U.Ring, M.T. Brandon, G.S. Lister, S.D. Willett), Geol. Soc. London, Spec. Publ. 154, 181-204.
- Van der Voo, French, A.R. (1974). Apparent polar wandering for the Atlantic-bordering continents: Late Cambrian to Eocene. Earth Science Review. 10, 99-119.
- Van Hinsbergen, D.J. Steinberger, B. Doubrovine, P. V. and Gassoller, R. (2011). Acceleration and deceleration of India-Asia convergence since Cretaceous: Roles of mantle plumes and continental collision. Jour. Geophysics Research, 116, doi: 10.1029/02010JB 008081.
- Van Steenis, C.G.G.J. (1963). Pacific Plant Areas, Vol. 1, Monograph 8, Manila: Natonal Institute of Science and Technology.
- Vauchez, A. Nicolas, A. (1991). Mountain building: strike-parallel motion and mantle anisotropy. Tectonophys. 185, 183-201
- Veevers, J.J., Powell, C. McA. and Johnson, B.D. (1980). Sea-floor constraints on the reconstruction of Gondwanaland. Earth and Planetary Science Letters. 51, 435-444.
- Verhoogen, J. (1980). Energetics of the Earth. National Academy of Sciences, Washington, D.C. 139p.
- Verma, O. and 4 Others. (2016). Historical biogeography of the Late Cretaceous vertebrates of India: Comparison of Geophysical and

Paleontological data. In: A. Khosla and S. G. Lucas (Eds).Cretaceous Period Biotic Diversity and Biogeography. Bull. New Mexico Museum Natural History and Sciences, 71, 317-330.

- Vine, F.J., Matthews, D.H. (1963). Magnetic Anomalies over Oceanic Ridges. Nature London 199, 947-949.
- Vogel, K. (1983). Global Models and Earth expansion. In Carey, S.W. The Expanding Earth – A Symposium. Sidney, 1981. University of Tasmania 17-27.
- Vogel, K. (1984). Beiträge zur Frage der Expansion der Erde auf der Grundlage von Globenmodellen. Z. geol. Wiss. 12, 563-573.
- Vogel, K. (1990). The expansion of the Earth an alternative model to the plate tectonics theory. In: Critical Aspects of the Plate Tectonics Theory; Volume II, Alternative Theories. Theophrastus Publishers, Athens, Greece, 14-34.
- Vogel, K. (2003). Global models of the expanding Earth. In Scalera, G and Jacob, K-H. (Editors) 2003. Why Expanding Earth? A book in honour of Ott Christoph Hilgenberg. INGV publisher Roma, 351-356.
- Vogel, K. (2012). Contribution to the Question of Earth Expansion Based on Global Models. In: The Earth Expansion Evidence, A challenge for geology, geophysics and astronomy. "Selected Contributions to the Interdisciplinary Workshop," (held in Erice, Sicily, Italy 4-9 October. 2011). Post-conference publication edited by GiacarloScalera (editor in chief), EnzoBoschi, and Stefan Cwojdziñski. 161-172. Rome.
- Wallin, E.T. Noto, R.C. Gehrels, G.E. (2000). Provenance of the Antelope Mountain quartzite, Yreka Terrane, California: Evidence for large-scale late Paleozoic sinistral displacement along the North American Cordilleran margin and implications for the mid-Paleozoic fringing-arc model. Geol. Soc. Am. Bull. Spec. Paper 347, 119-131. Doi: 10.1130/0-8137-2347-7.119.
- Walther, H.J., von Gehlen, K., Haditsch, G., Maus, H.J. (1999). Lagerstättenkundliches Wörterbuch. GDMB, Clausthal, 688 pp.
- Wang C. Jin A. (2006). Mechanism of the Mafic Dyke Swarms Emplacement in the Eastern Block of the North China Craton. In: Hou G. and Li J. (eds.) Precambrian Geology of the North China Craton. Journal of the Virtual Explorer, Electronic Edition, ISSN 1441-8142, vol. 24, paper 3, doi:10.3809/jvirtex.2006.00161.
- Wegener, A. (1912). Die Entstehung der Kontinente und Ozeane. Geologische Rundschau 3, 276-292.

- Wegener, A. (1912). The Origins of continents and oceans. (Dover Earth Science: 1915). Originally presented at A Yearly Meeting of the German Geological Society (6 January, 1912).
- Wegener, A. (1915). Die Entstehung der Kontinente und Ozeane (The Origin of Continents and Oceans). Sammlung Vieweg Nr. 23, Braunschweig, 94p.
- Wegener, A. (1924). The Origin of Continents and Oceans. (trans. 3rd ed.). Methuen, London; Dutton & Co. New York, pp.212.
- Wegener, A. (1966). The origin of continents and oceans (trans. 4rd ed.). Dover Publications, New York.
- Welsh, W.E. Doyle, L.R. (2013). World with two stars. Scientific American 309 (5): 4. (Nov. 2013). 40-47. DOI: 10. l038/scientific American 1113-40.
- Wenbin S, and Sung-Ho, N. (2017). Atmospheric acceleration and Earth expansion deceleration of the Earth rotation. Geodesy and Geodynamics. 8, 421-426.
- Wertenbaker, W. (1974). The Floor Of The Sea: Maurice Ewing and the Search to Understand the Earth. ISBN: 978-0316931212.
- Wilhelm Reich Infant Trust. https://www.wilhelmreichtrust.org/biography.html.
- Winchester, S. (2001). The map that changed the world. Viking, pp.338.
- Wingate, M.T.D., Pisarevsky, S.A., Evans, D.A.D. (2002). Rodinia connections between Australia and Laurentia: no SWEAT, no AUSWUS?, Terra Nova 14, No. 2, 121-128.
- Wood, J.A. (1968). Meteorites and the origin of planets. New York: The McGraw Hill Companies, 117.
- Wood, R.M. (1979). Is the Earth getting bigger! Some geologists believe that our world is expanding. New Scientist 8 February 1979. p 387-388.
- Wood, R.M. (1985). Dark Side of the Earth. Harper Collins Publishers.
- Wright, L.A. Troxel, B.W. (1969). Chaos structure and Basin and Range normal faults: Evidence for a genetic relationship. Geol. Soc. Am. Abstracts with Programs, 1/7, 242.
- Wright, L.A. Troxel, B.W. (1973). Shallow fault interpretation of Basin and Range structure, southwestern Great Basin. In: Gravity and Tectonics (Eds. K.A. de Jong, R. Scholten), Wiley, New York, 397-407.
- Xiao W., Songlian A O., Yang L, Chunming H Bo W, Zhang J E, Zhang, Z Y, Rui L, Zhan Yu C and Soong S H (2017) Anatomy of composition and nature of plate convergence: Insights for alternative thoughts for terminal India-Eurasia collision. China Earth Sciences, 60, 1015-1039.

- Yano, T. Vasiliev, B.I. Choi, D.R. et al. (2011). Continental rocks in Indian Ocean. NCGT Newsletter 58, (Australia NGCT.org, 2011). 09-28.
- Yuecheng, C. et al. (1998). A new interpretation of the Himalayan orogenic belt. Chinese Science Bulletin, 43.1, 83-84. DOI: 10.1007/BF02885523.
- Young, C. J. Lay, T. (1987). The core-mantle boundary. Earth Planet Science Annual Review, 15, (1987).25-46.
- Young, T.E. (2010). Cloudy with a chance of stars. Scientific American V. 302. 34-41.DOI:10.1038/scientific American 0210-34.
- Zagorevski, A. et al. (2008). Tectonic architecture of an arc-arc collision zone, Newfoundland Appalachians. Annals of Geophysics, Supplement to V.49, No. 1. Special Paper #436 in Draut A. Clift, P.D. and D.W. Scholl (Eds.). Formation and application of the sedimentary record in arc collision zones. (Boulder, CO: Geographical Society of America, Inc. Special Paper #346,). 309-334.
- Zheng, H. Powell, C.M. Zhou, Z.A.J. Dong, G. (2000). Pliocene uplift of the northern Tibet Plateau. Geology, 28, 715-718.
- Zolensky, M.E. et al. (2006). Mineralogy and petrology of Comet 81 P/Wild 2 Nucleus Samples. In Science, V. 314, No. 5806. (Stanford, CA: Highwire Press, 2006).1735-1739.